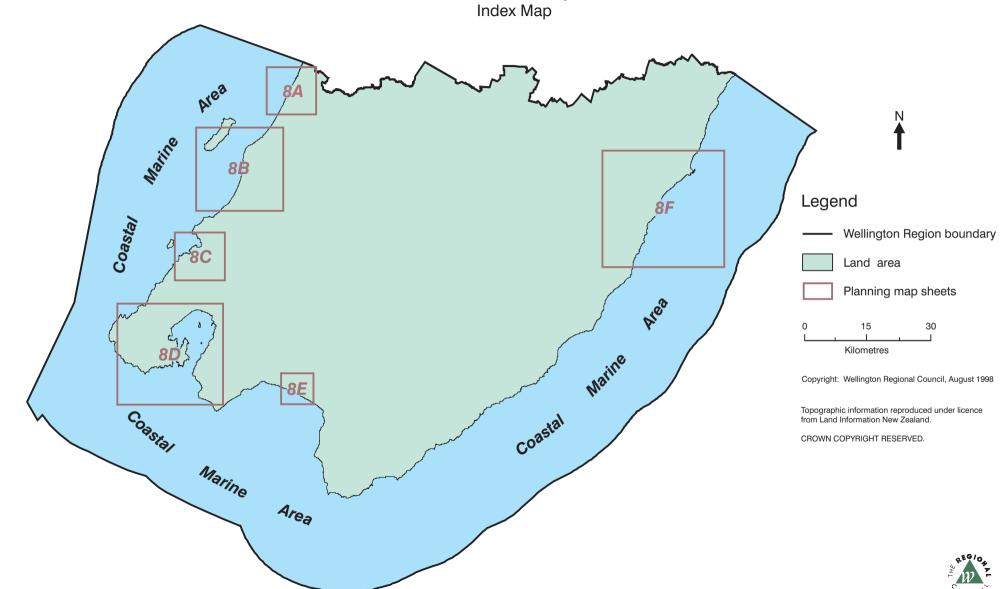
Regional Coastal Plan

Coastal Water Quality Classes





Coastal Water Quality Classes Water Managed for Contact Recreation Purposes Otaki and Te Horo

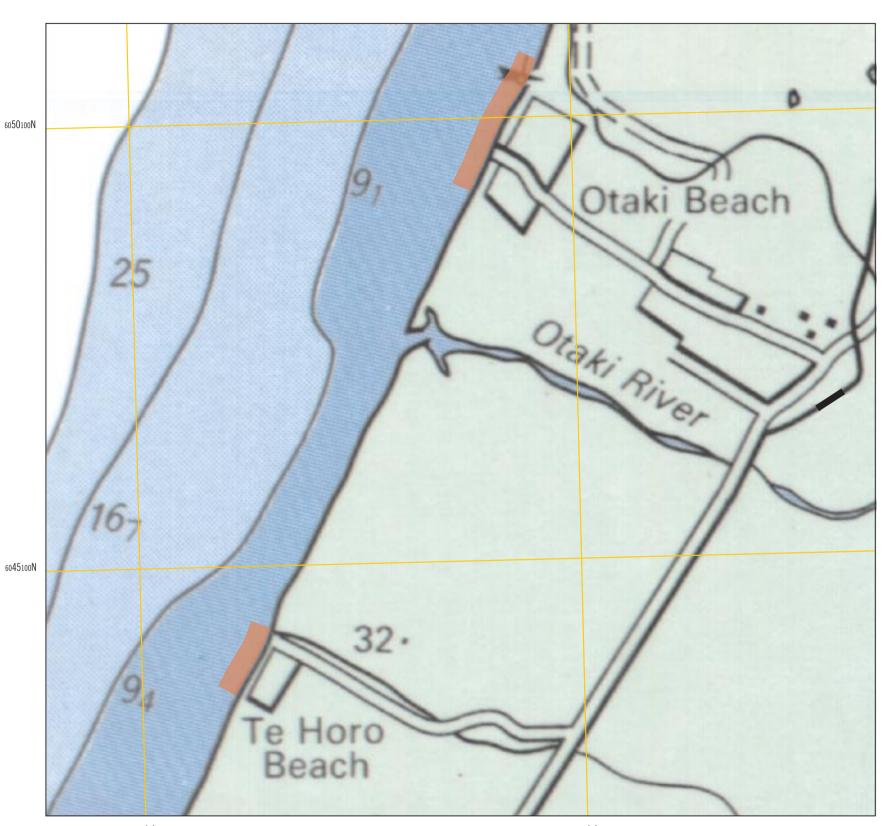
6050100N

This map illustrates water areas managed for contact recreation purposes.

The extent of the areas managed for contact recreation purposes is defined by the appropriate shading.

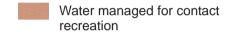
The maps are INDICATIVE only.

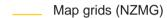
Boundary details are provided in the tables at the beginning of this section.

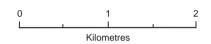




Legend



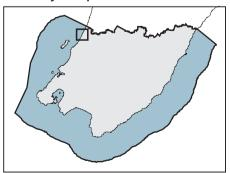




Grid references derived from: NZMS 260 R25 Te Horo

CAUTION

NOT TO BE USED FOR NAVIGATION Part of Chart NZ 46 Cook Strait reproduced by permission of Land Information New Zealand





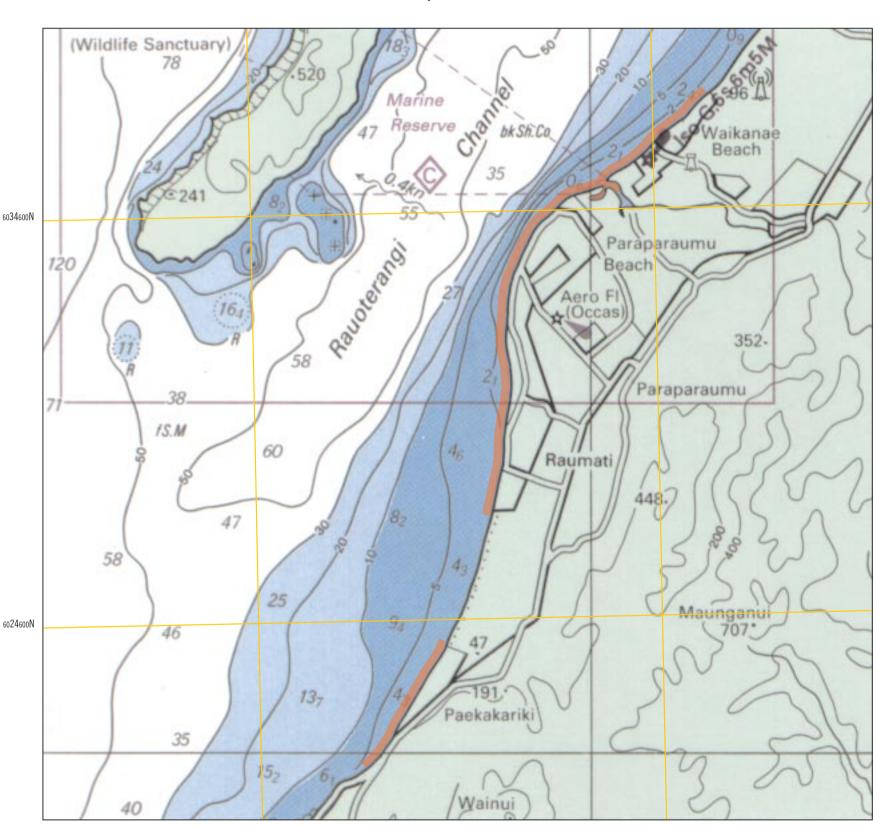
Coastal Water Quality Classes Water Managed for Contact Recreation Purposes Kapiti Coast

This map illustrates water areas managed for contact recreation purposes.

The extent of the areas managed for contact recreation purposes is defined by the appropriate shading.

The maps are INDICATIVE only.

Boundary details are provided in the tables at the beginning of this section.






Legend

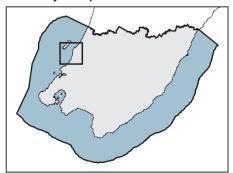
Water managed for contact recreation

____ Map grids (NZMG)



CAUTION

NOT TO BE USED FOR NAVIGATION Part of Chart NZ 46 Cook Strait reproduced by permission of Land Information New Zealand





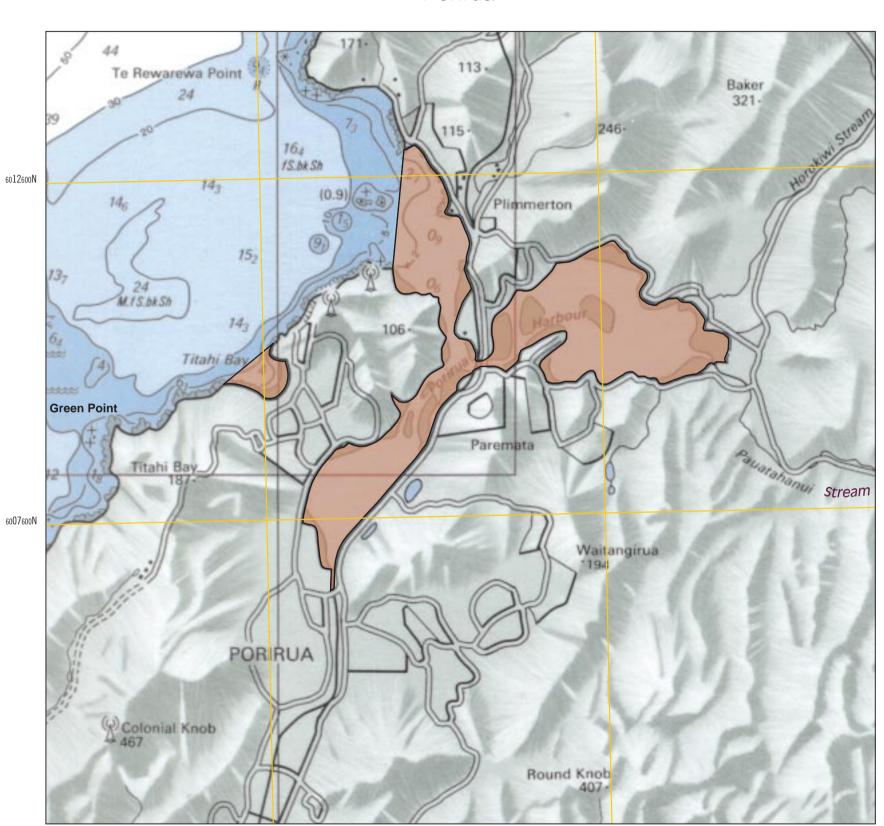
Coastal Water Quality Classes Water Managed for Contact Recreation Purposes Porirua

This map illustrates water areas managed for contact recreation purposes.

The extent of the areas managed for contact recreation purposes is defined by the appropriate shading.

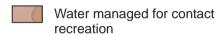
The maps are INDICATIVE only.

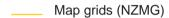
Boundary details are provided in the tables at the beginning of this section.

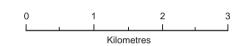




Legend



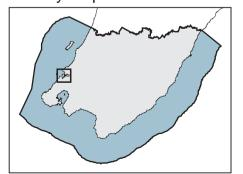




Grid references derived from: NZMS 260 R26 Paraparaumu NZMS 260 R27 & Pt Q27 Wellington

CAUTION

NOT TO BE USED FOR NAVIGATION Part of Chart NZ 463 Approaches to Wellington reproduced by permission of Land Information New Zealand





Coastal Water Quality Classes Water Managed for Contact Recreation and Shellfish Gathering Purposes Wellington

N ↑

This map illustrates water areas managed for contact recreation purposes.

The extent of the areas managed for contact recreation purposes is defined by the appropriate shading.

59**90**900N

5980900N

The maps are INDICATIVE only.

Boundary details are provided in the tables at the beginning of this section.

WELLINGTON

Legend

W N


Water managed for contact recreation



Water managed for shellfish gathering



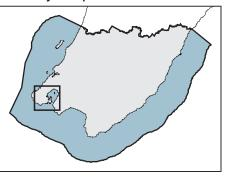
Map grids (NZMG)



Grid references derived from: NZMS 260 R27 & Pt Q27 Wellington NZMS 260 R28 Turakirae

CAUTION

NOT TO BE USED FOR NAVIGATION Part of Chart NZ 463 Approaches to Wellington reproduced by permission of Land Information New Zealand







Coastal Water Quality Classes Water Managed for Contact Recreation Purposes Lake Onoke

This map illustrates water areas managed for contact recreation purposes.

The extent of the areas managed for contact recreation purposes is defined by the appropriate shading.

The maps are INDICATIVE only.

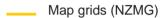
Boundary details are provided in the tables at the beginning of this section.

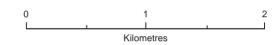




Legend



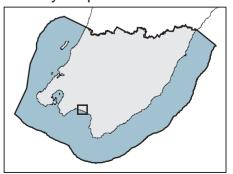




Grid references derived from: NZMS 260 R28 Turakirae

CAUTION

NOT TO BE USED FOR NAVIGATION Part of Chart NZ 463 Approaches to Wellington reproduced by permission of Land Information New Zealand





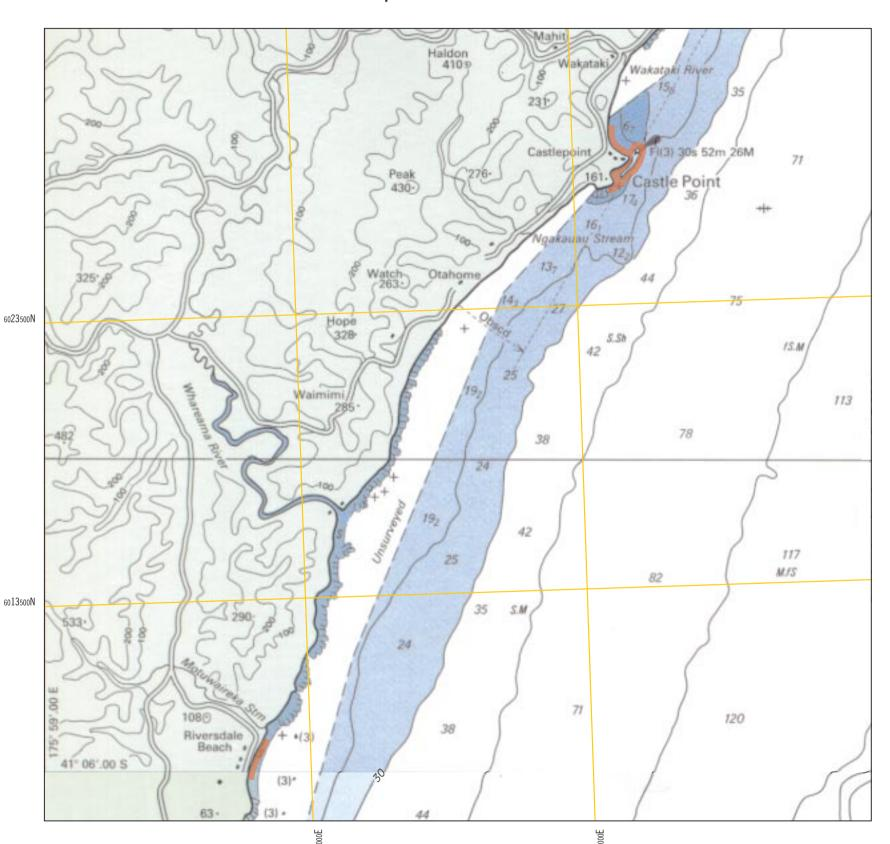
Coastal Water Quality Classes Water Managed for Contact Recreation Purposes Castlepoint and Riversdale

This map illustrates water areas managed for contact recreation purposes.

The extent of the areas managed for contact recreation purposes is defined by the appropriate shading.

The maps are INDICATIVE only.

Boundary details are provided in the tables at the beginning of this section.





Legend

Water managed for contact recreation

____ Map grids (NZMG)



Grid references derived from: NZMS 260 T27 Te Wharau NZMS 260 U26 Castlepoint

CAUTION

NOT TO BE USED FOR NAVIGATION Part of Chart NZ 57 Blackhead Point to Castle Point NZ 58 Castle Point to Cape Palliser reproduced by permission of Land Information New Zealand

