

# Regional Parks network management plan

Quality for Life





# Chairperson's foreword

I am pleased to present the first Network Management Plan for Greater Wellington's Regional Parks. Our regional parks are wonderful assets and we want to look after them so that they continue to provide opportunities for generations to come.

This network management plan is the first step in the review of all our regional park management plans and represents a new approach in planning for the future of our parks. For the first time we have developed an overarching management framework that sets out the future direction for management of all our regional parks. This plan provides a structure for addressing issues common to all parks in a consistent and comprehensive way.

Management plans guide the long-term management of the lands they cover and provide the opportunity for the community to have a say in how these lands are managed and used. They ensure that the important values of the regional parks are considered when making decisions about land uses, developments or activities, and they provide direction about how conflicting demands and values should be addressed.

Following this network management plan, park-specific plans will be developed that provide the detailed management proposals for each park, consistent with the direction set in the network management plan. This network management plan will not tell you where you can ride a bike in a particular park – the park-specific plans will provide that level of detail. Work on the Belmont Regional Park management plan will begin in September this year while that for East Harbour Regional Park will start in the new year.

I would like to thank all those people who have contributed to the development of this plan with time, ideas and suggestions. We received a large number of submissions on this plan and we have done our best to address the community's wishes. We feel that the plan provides a solid basis for managing our regional parks into the future. We look forward to working with you on the development of the park specific plans.

**Margaret Shields** 

Mayout Bull

Chairperson, Greater Wellington Regional Council

WGN\_DOCS#149348 PAGE 1 of 89

# **Contents**

Introduction	5
The future of our parks – the vision	5
Purpose of this network management plan	5
Future make-up of the network	6
How to use this document – overview of the plan	7
Section 1: Wellington regional parks – an overview	9
Regional parks in context	10
The relationship of regional parks to other public lands	14
Common elements of management across Council lands	18
Parks – places worth keeping	18
Working towards the vision	20
Planning for success	21
Consultation to date	23
Section 2: The plan for Greater Wellington parks	25
This section contains the objectives and policies for regional parks	25
Part A – Conserving our environment and cultural heritage	27
Sustaining our environment	28
Maintaining diverse landscapes	39
Protecting cultural heritage	42
Part B – Sustaining community and recreational opportunities and use	49
Providing opportunities	50
Managing use to protect values	52
Part C – Partnerships in parks	67
Involving community partners	68
Working together with Tangata Whenua	71
Section 3 – Monitoring and review	75
Appendix 1 – Relevant legislation	78
Appendix 2 – History of Regional Council-owned land on regional parks	89

WGN\_DOCS#149348 PAGE 3 of 89

# Introduction

# The Future of our parks – the vision

To enhance quality of life in the Wellington region by providing regional parks where:

- our environment and cultural heritage are managed for the benefit of current and future generations
- people can fully and actively use, recreate in, enjoy and learn from these lands in a sustainable 1 manner
- the community is actively involved
- Tangata Whenua interests are respected.

# This vision recognises that:

- Regional parks are part of a network of lands managed (but not necessarily owned or occupied) by Greater Wellington Regional Council, containing resources that are, and will increasingly be, important for the long-term sustainable future of the region and its people.
- Regional parks need to protect our environment<sup>2</sup> and cultural heritage, and offer a wide range of recreational experiences and opportunities for the use and enjoyment of the whole community, in ways that provide for current and future generations. Regional parks are an important way of introducing our increasingly urban population to the outdoors.
- Continuing and enhancing community involvement in and education and enjoyment of the parks by providing opportunities to visit and learn about them is a fundamental purpose of their management.
- Tangata Whenua maintain strong links with, and interests in, the lands on which regional parks are established.

# Purpose of this network management plan

This network management plan sets out the direction for managing the existing regional parks in the Wellington region. It provides a framework for addressing issues common to all regional parks and managing them in a comprehensive and consistent way. The network management plan is not intended to deliver funding to achieve its objectives, however it will guide the resourcing decisions that need to be made for existing parks.

Consistent with the direction set in this network management plan park-specific management plans will be developed to provide detailed policy for each park. These plans will highlight the unique nature and values of each park and set out the specific objectives and policies for managing them.

WGN\_DOCS#149348 PAGE 5 of 89

<sup>&</sup>lt;sup>1</sup> There are many definitions of sustainability with common themes. When referring to sustainable activities or sustainability in this plan we mean an approach that provides for the:

<sup>(</sup>i) the social, economic and cultural well-being of people and communities; and

<sup>(</sup>ii) the need to maintain and enhance the quality of the environment; and

<sup>(</sup>iii) the reasonably foreseeable needs of future generations

<sup>&</sup>lt;sup>2</sup> The definition of environment is taken from the Resource Management Act 1991: "Environment' includes--- (a) Ecosystems and their constituent parts, including people and communities; and (b) All natural and physical resources; and (c) Amenity values; and (d) The social, economic, aesthetic, and cultural conditions which affect the matters stated in paragraphs (a) to (c) of this definition or which are affected by those matters".

In developing this plan, we have looked ahead to identify the important challenges and changes that may face regional parks, and how we will manage them. The plan will be reviewed every five years and as necessary (See Section 3). This will provide opportunities to assess our objectives, consider new issues and circumstances, and ensure that this plan continues to be relevant and provides a clear direction to guide park management into the future.

# Future make-up of the network

This plan focuses on the management of the current park network managed by Greater Wellington rather than the acquisition of new areas. Greater Wellington's priorities for expanding regional parks are identified in the Long Term Council Community Plan.

Greater Wellington plans to add Whitireia Park and Wairarapa Wetlands to the regional parks network in 2005/06 and 2007/08 respectively and to investigate a possible Wellington South Coast trail in 2003/04.

Any additions to the network would be covered by this network plan as well as by a park specific plan developed for it.

PAGE 6 of 89 WGN\_DOCS#149348

# How to use this document - overview of the plan

# Section 1 – Wellington regional parks – an overview

This explains the role of Greater Wellington Regional Council, our vision for the region, and why we have regional parks. It provides important background on the values and benefits of regional parks and forests.

# Section 2 – The plan for Greater Wellington parks

This section sets out how we will manage the regional parks to protect the environment and cultural heritage values and provide for sustainable use. It is divided into three main parts:

# Part A – Conserving our environment and cultural heritage

Sustaining our environment Maintaining diverse landscapes Protecting cultural heritage

# Part B – Sustaining community and recreational opportunities and use

Providing opportunities Managing use to protect values

# Part C – Partnerships in parks

Involving community partners
Working together with Tangata Whenua

# Each of these parts contains:

- a context section to explain briefly the background and our approach
- objectives our broad aims for the parks
- policies what we will do to achieve our aims.

# Section 3 – Monitoring and review

• This part sets out how the plan will be monitored and reviewed.

WGN\_DOCS#149348 PAGE 7 of 89

# Section 1: Wellington regional parks – an overview



Aerial view of the southern portion of East Harbour Regional Park (WOOLF PHOTOGRAPHY LTD)

WGN\_DOCS#149348 PAGE 9 of 89

# Regional parks in context

# The role of Greater Wellington Regional Council

Greater Wellington Regional Council has two closely related roles of environmental and land management. It has an important role in looking after the region's natural resources, like air, soil and water, so that these are sustained for the needs and enjoyment of our own and future generations. Our specific responsibilities include environment management, flood protection and land management, provision of regional parks, public transport planning and funding, and delivering drinking water to the cities of the Wellington metropolitan area.

We manage and care for large areas of land containing resources that are important for the long-term sustainable future of the region and its people, including:

- regional parks to provide the community with outdoor recreation opportunities, and for environmental and heritage management and protection
- regional forests for use as future water collection areas, plantation forestry, recreational access, and environmental and heritage management and protection
- water collection areas from which water is collected to supply much of the western part of the region
- river corridors for flood protection, recreational access, and environmental and heritage management and protection.

Greater Wellington has historically had a role in land and environmental management, through its roles in water supply provision, soil conservation and regional parks. However, the introduction of the Resource Management Act 1991 gave Greater Wellington new roles and responsibilities for ensuring sustainable management of natural resources across the region. This regulatory responsibility extends to all lands (both private and public) and natural resources in the region, including those that Greater Wellington is responsible for managing.

Many of the areas under Council management are important to the region's biological diversity and ecosystem functioning, some contain sites of historic and cultural heritage importance, and many have significant public value for use and recreation. In carrying out its roles as land manager, Greater Wellington has regard to its wider management responsibilities and other land and resource managers in the region, to ensure that the region's resources are sustained to meet the needs of the community both now and in the future.

# Wellington's regional parks

Wellington's regional parks were established in response to an identified need for "semi-remote" outdoor recreation opportunities, particularly on the fringe of urban areas. They provide accessible open space and recreational opportunities for the regional community while protecting important landscape, heritage and environmental values.

PAGE 10 of 89 WGN\_DOCS#149348

Greater Wellington manages five regional parks (see Map 1):

- Queen Elizabeth Park (on the Kapiti Coast)
- Battle Hill Farm Forest Park (on the Paekakariki Hill Road)
- Belmont Regional Park (on the hills between Wellington, Lower Hutt and Porirua)
- Kaitoke Regional Park (north of Upper Hutt off State Highway 2)
- East Harbour Regional Park Pencarrow (on the hills behind Eastbourne and Baring Head).

This network management plan covers these five regional parks only. Other Council lands are addressed through a range of other management plans.

# Legal status

The Local Government Act 1974 empowered Greater Wellington to hold, manage and purchase land for regional parks to protect natural, environmental, landscape, educational, heritage and archaeological values or for its recreational significance or potential. This Act has since been replaced by the Local Government Act 2002.

The 2002 Act provides a new framework for local authorities to play a broad role in promoting the social, economic, environmental and cultural well-being of their communities through a sustainable development approach. The Act sets out principles and consultation requirements for local authorities in performing its functions. The only specific provisions relating to parks and reserves are about restrictions on disposal. It requires local authorities to consult before selling any park or part of a park that is not a reserve under the Reserves Act 1977. The Act also allows Regional Councils to apply for regional parks to be protected in perpetuity through an order in Council (although such protection does not prevent Greater Wellington from selling land to make minor boundary adjustments for the purpose of making administration more efficient). (See Appendix 1.)

While the 2002 Act replaces much of the 1974 Act, the provisions from the 1974 Act relating to Wellington regional parks have been retained for another five years. For the next five years, Wellington's regional parks will be managed according to the specific provisions of the 1974 Act relating to regional parks and the more general principles for local authorities established in the 2002 Act.

All five parks are designated as regional parks under the Local Government Act 1974, but some areas are also reserves under the Reserves Act 1977 (see Table 1 below and Map 1). The majority of reserves are recreation reserves, with some areas of scenic, historic and local purpose reserve. The whole of Queen Elizabeth Park, along with parts of Belmont and East Harbour Regional Parks are recreation reserves. The Reserves Act specifies allowed uses of areas that are linked closely to the purpose of the reserve.

WGN\_DOCS#149348 PAGE 11 of 89

# Requirement for management plans

The Reserves Act 1977 and the Local Government Act 1974 both require Greater Wellington to develop park management plans. This network management plan, along with subsequent park-specific plans, will meet those requirements. The Local Government Act 2002 does not require park management plans to be developed although it does allow for them. However, as many areas of regional parks are also reserves, Greater Wellington will still be required to develop plans under the Reserves Act. The network plan and park specific management plans will be reviewed within five years.

# Ownership status

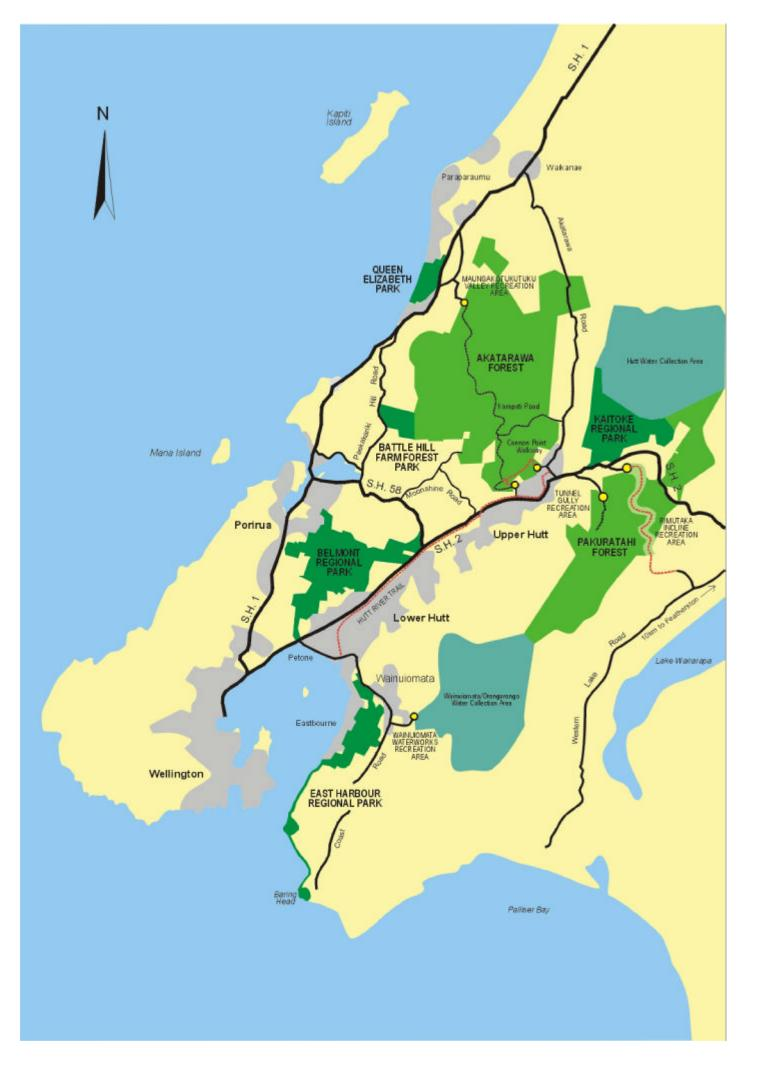
While Greater Wellington manages the five regional parks, it does not own or occupy all the land within them. For example, Queen Elizabeth Park is owned by the Crown, and Greater Wellington has been appointed to control and manage it as a regional park, while Belmont Regional Park and East Harbour Regional Park both contain land owned by other agencies. Agreement has been reached for day to day management and control of the Hutt City Council and DoC lands in Belmont Regional Park and in the northern block of East Harbour Regional Park to be transferred to Greater Wellington. This means that Hutt City Council and DoC will continue to own the land but the management of these areas will be the responsibility of Greater Wellington. Other agencies that own land within the parks have all been consulted in the development of this management plan and support it.

Both Battle Hill Farm Forest Park and Kaitoke Regional Park are owned entirely by Greater Wellington.

Table 1: Legal and ownership status of the regional parks

Regional park	Title held by	Legislative status
Battle Hill Farm Forest Park	Greater Wellington Regional Council	Regional park under Local Government Act 1974.
Belmont Regional Park	Porirua City Council	Regional park under Local Government Act 1974.
	Wellington City Council	The park includes:
	Greater Wellington Regional Council	<ul> <li>Freehold land</li> </ul>
	Landcorp Farming	<ul> <li>Reserves under the Reserves Act 1977, mainly recreation.</li> </ul>
	Hutt City Council	
	Department of Conservation (Wellington Regional Council appointed to control and manage)	<ul> <li>Walkways under the Walkways Act 1990.</li> </ul>
East Harbour Regional Park	Hutt City Council	Regional Park under Local Government Act 1974.Parts of the park are also Reserves under the Reserves Act 1977 including Recreation, Scenic, and Esplanade reserves.
	Department of Conservation (Wellington Regional Council appointed to control and manage some Department of Conservation lands)	
	Greater Wellington Regional Council	
Queen Elizabeth Park	Department of Conservation (Wellington Regional Council appointed to control and manage)	Regional Park under Local Government Act 1974.
		Whole park is also Recreation Reserve under the Reserves Act 1977.
Kaitoke Regional Park	Greater Wellington Regional Council	Regional Park under Local Government Act 1974.

PAGE 12 of 89 WGN\_DOCS#149348



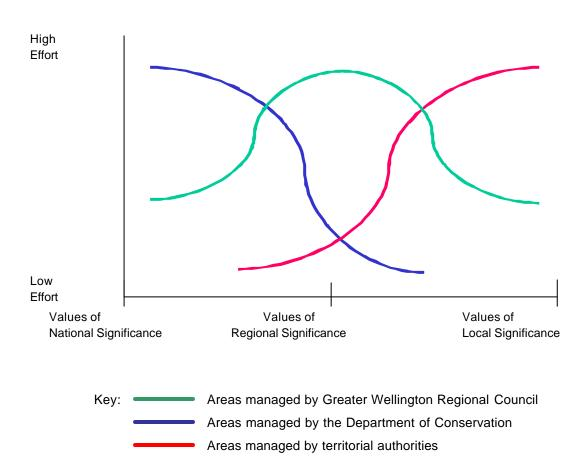
# The relationship of regional parks to other public lands

Regional parks are an important recreational and conservation resource alongside local parks, regional forests and water collection areas, forest parks, conservation areas, and our rivers and coastline.

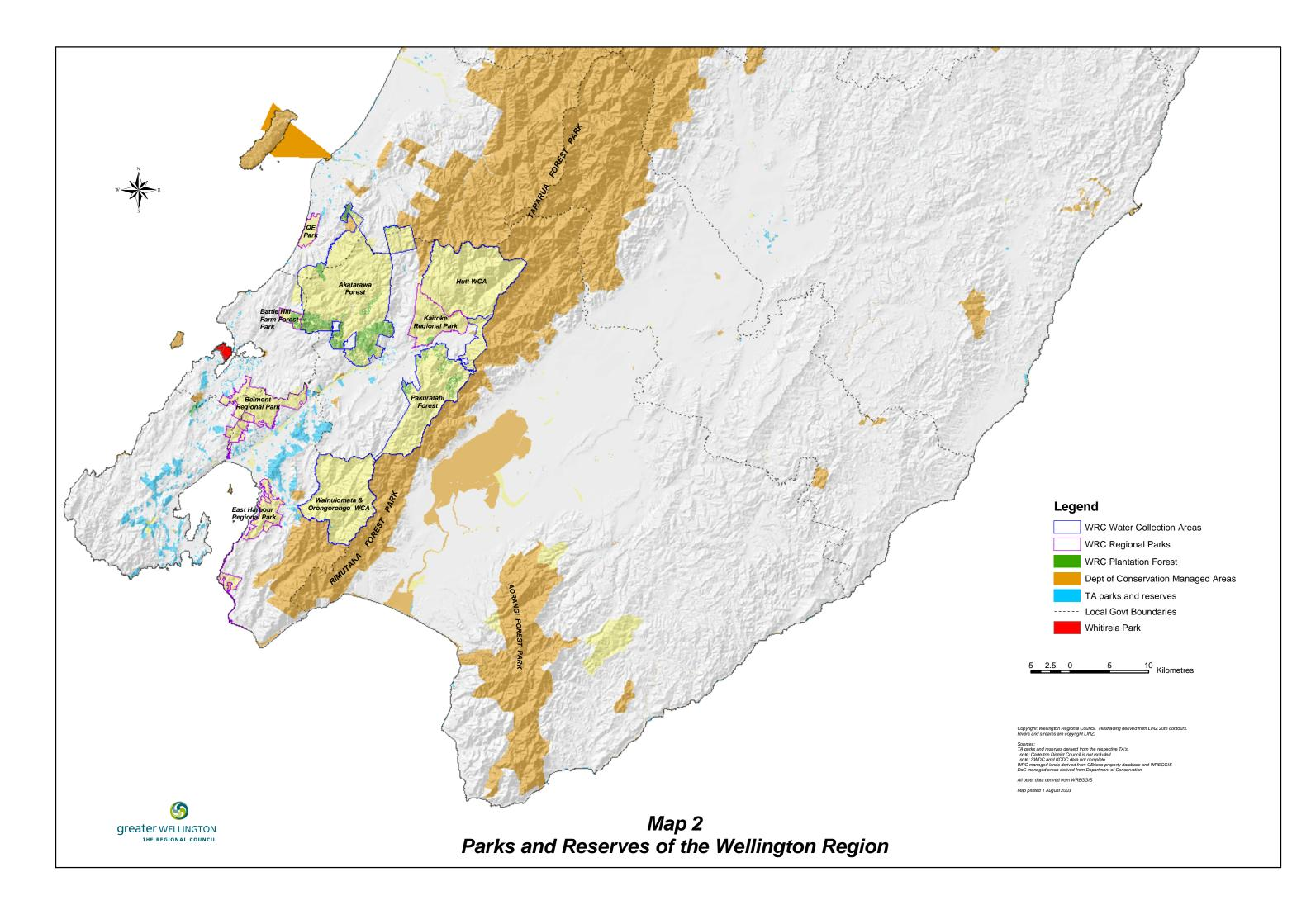
Regional parks are not the only parks and recreation areas available to the community. The Department of Conservation (DoC) and territorial authorities (district councils) also manage a number of parks and reserves for the public, while Greater Wellington manages other lands that contribute to recreational opportunities (see Map 2).

The various levels of government provide different opportunities in terms of recreation and conservation, although they overlap to some extent. Each differs in terms of the emphasis it places on recreation and conservation, and the scale and nature of parks it provides, as indicated in the Governance Continuum (below).

# **Governance continuum**



PAGE 14 of 89 WGN\_DOCS#149348



Under the Conservation Act 1987, DoC is charged with conserving the natural and historic heritage of New Zealand for present and future New Zealanders. It also has a mandate to foster recreation where that recreation is consistent with conservation values. DoC generally focuses its efforts (and manages land) in areas of national conservation and recreation significance (e.g. National Parks). The lands DoC manages are predominantly distanced from urban areas and tend to offer low-impact recreational opportunities, such as tramping. In the Wellington region, the Department's lands range from "back country drive in" to "remote experience".

At the other end of the spectrum, territorial authorities focus on meeting local community and recreation needs by providing smaller parks, sports fields, playgrounds, local reserves and urban beaches. These parks are usually managed under the Reserves Act 1977 and are much less focused on natural and historic heritage conservation than DoC reserves and parks. Some territorial authorities also provide larger, multi-purpose parks, and while these can contain large natural areas, they are usually smaller than regional parks. In the Wellington region, city and district council reserves generally fall in the "urban" and "urban fringe" range.

Regional parks lie somewhere in between in both scale and focus. They provide a mix of conservation and recreational opportunities, focusing on protecting values of regional significance. In recreational terms, regional parks span the range from "urban" to "back country". They are large open spaces or areas of bush near to urban areas that are visited by people across the region.

Other areas of land managed by Greater Wellington contribute to the protection of environmental and heritage values and the provision of recreational opportunities. The Akatarawa and Pakuratahi Forests, while held for future water supply, are large areas of land that provide extensive recreational opportunities complementing those of other public lands. For example, the Akatarawa Forest is a key area for trail biking and 4WD groups.

River corridors, such as the Hutt River trail, also provide public access to rivers for recreation and key links between recreational areas. River corridors can also be important links between remaining areas of native bush.

Together, these various public lands offer a broad spectrum of recreational opportunities and meet a wide range of community, environmental and conservation needs. Greater Wellington, DoC and territorial authorities work together to ensure that environmental and heritage values are protected in the most appropriate ways, and that recreational opportunities across the region enhance and complement one another to address the needs of communities.

WGN\_DOCS#149348 PAGE 17 of 89

\_

<sup>&</sup>lt;sup>3</sup> These categories are based on the Recreation Opportunity Spectrum – a tool for classifying land in terms of the recreational opportunities it provides. There are eight categories ranging from most to least accessible and serviced: urban, urban fringe, rural, back country drive in, back country four wheel drive, back country walk in, remote experience, and wilderness. All types exist in the Wellington region except for wilderness.

# **Common elements of management across Council lands**

As described above Greater Wellington manages a large amount of land for recreation, water collection, plantation forestry and flood protection. Many of these areas have important recreational, environmental and heritage values that need to be managed alongside their primary purpose. Management plans for regional forests, water collection areas and rivers set out the balance appropriate for each area.

While each land type is held and managed for a different primary purpose, their management shares many common elements and they are managed as a network where appropriate:

- Provision for sustainable use Environmental and heritage values are managed for the benefit of both current and future generations. This means that activities are allowed for where they are compatible with the values (and primary purpose) of the area. For example, recreational activities may be restricted in areas of high ecological value.
- Provision of a range of opportunities for recreation and use Together these lands provide a wide range of opportunities for the region that complement those provided by other agencies. While we can't provide all opportunities in all areas, we can provide a range of opportunities across them all.
- Community involvement The community is actively involved in these areas through participation in activities and community groups.
- Tangata Whenua interests are respected Tangata Whenua are involved in the management of these different lands according to their particular interests.
- Collaborative management We have a team of rangers who have responsibility for different parts of the network but work collaboratively to manage the network as a whole.
- Linkages Greater Wellington considers linkages between different Council lands and between Council and other public lands that can serve as recreational and ecological corridors.

# Parks - places worth keeping

Parks protect unique and diverse values

Each park provides a different experience and contains unique features and values. For example:

- Kaitoke Regional Park high-quality indigenous forest, bush walks, rivers, rare plants and animals, native fish, water supply facilities, opportunities for swimming, camping, rafting and picnicking.
- Belmont Regional Park wide open spaces and hilltops, indigenous forest remnants, excellent views, rare geckos, World War II heritage features, opportunities for walking, cycling and horse riding.

PAGE 18 of 89 WGN\_DOCS#149348

- Battle Hill Farm Forest Park a working farm and plantation forestry area, educational opportunities, a New Zealand Wars site, indigenous forest remnant, opportunities for walking, cycling and horse riding.
- Queen Elizabeth Park sandy beaches, coastal dune systems, wetlands, rare native fish, World War II and Maori archaeological features, indigenous forest remnants, opportunities for picnicking, walking and cycling.
- East Harbour Regional Park a rugged rocky shore, lakes and wetlands, beech forest, rare plants and animals, Maori archaeological features, historic lighthouses, opportunities for walking and cycling.

# Parks conserve cultural and scenic values

Parks protect natural, scenic and cultural values that contribute significantly to the identity of the Wellington region and its people. The parks conserve important natural areas such as native bush, wetlands and dunes which are home to many unique plants and animals.

Scenic landscapes, cultural values and historic sites in parks represent the living history of our relationships with the land. All these values are special and irreplaceable parts of our identity and should be protected for future generations.

Tangata Whenua maintain links with the lands on which the parks have been established. The parks contain many areas and values of significance to Tangata Whenua, who continue to have interests in the lands, consistent with Greater Wellington's statutory governance and management role and reasonable public use and enjoyment.

Parks provide important open spaces near urban areas and contribute to the scenic backdrop of the region. By protecting a diversity of landscapes, they provide an important opportunity for people in the region to experience, enjoy and connect with our natural and cultural heritage.

# Parks give social and economic benefits

Our children visit the parks with their schools to plant trees and learn how to look after the environment. Members of the community are involved in projects to protect or restore the natural and historic features of the parks. The parks also provide venues for community and sporting events.

We receive economic benefits from commercial activities that occur at the parks and forests by increasing visitors to the region and providing jobs in recreation or tourism-related areas.

# Parks provide opportunities for enjoyment and relaxation

Parks are popular places for walking, biking and picnics with the family plus a whole lot more. People can relax and enjoy the surroundings, take small or long walks, or engage in more adventurous activities such as mountain biking. Parks can also be places for organised recreation such as guided trips. Together the parks provide a wide range of opportunities for different activities in different environments – from open hilltops to dense forests to coastal dunes.

WGN\_DOCS#149348 PAGE 19 of 89

# Parks are important places to protect

As natural places and open space become rarer with increasing urbanisation and development, the challenge for park management is to balance use with the protection of natural and cultural heritage values.

# Working towards the vision

This network management plan sets out a vision and objectives for the regional parks that express the overall management intentions for the next five years. The plan provides for possibilities within the parks, but is not designed to determine specific results. Rather, it sets broad parameters within which activities will take place, and establishes factors to be considered when assessing activities and making management decisions.

The detailed objectives and policies for each park will be set out in the park-specific management plans, which will be developed within the parameters of this network management plan. In addition, asset management plans determine the levels of service for buildings, structures, tracks and environmental assets in the parks, while the *Annual Plan* establishes how our management plans will be implemented and what will be delivered each year.

This network management plan is not intended to deliver funding to achieve its objectives, however it will guide the resourcing decisions that need to be made for existing parks. Funding is determined through other processes and may not be available to meet all the objectives and policies of this plan at one time. Achievement of these will be determined by the availability of resources and the level of community support.

# The vision in context – relationship to other plans

This network management plan has been developed in the context of other Regional Council plans, documents and strategies. *Towards a Greater Wellington, the Long Term Council Community Plan* provides the strategic context for the plan, and it is also influenced by other key (and often legally binding) Council documents and policies such as the *Regional Policy Statement*, *Regional Plans* and associated programmes such as Greater Wellington's biodiversity programme.

The chart on the next page indicates the relationship between this network management plan and other relevant Council plans and documents.

# Resourcing the vision

Greater Wellington's *Long Term Council Community Plan* and *Annual Plan* allocate the resources that determine the achievement of the vision in this plan. All local authorities are required to have an *Annual Plan* that outlines the nature and scope of their activities over the financial year and the funds required to carry them out. It is the *Annual Plan* that determines the rating level for the region.

As this network management plan and the park-specific management plans will contain objectives and policies for managing regional parks, they may influence the contents of Greater Wellington's *Annual Plan* and budget. In preparing this and future plans, Greater Wellington has to have regard to the potential costs for ratepayers. The network and park-specific management plans will set out the vision for regional parks – however, the objectives will not necessarily be achieved immediately; the pace will always be determined by resource limits. What is important is that we have a vision of where we want to be and that we strive to attain it.

PAGE 20 of 89 WGN\_DOCS#149348

Many of the objectives and policies contained in this and future plans will require Greater Wellington to undertake specific activities. In many cases, Greater Wellington is already doing these; however, others are new. All activities proposed in this and future plans will be subject to scrutiny through Greater Wellington's *Annual Plan* and budgetary process, which sets performance indicators against which Greater Wellington can be measured, monitored and held accountable to the community.

Greater Wellington is committed to looking at ways to minimise the rates burden on ratepayers for providing its services. While rates provide the bulk of funding for regional parks, around one-tenth of our funding generally comes from other sources such as commercial activities, concessions and fees for use of facilities. Greater Wellington's Policy for Recreation and Tourism<sup>4</sup> establishes criteria and a fees structure for managing activities in regional parks that require levels of service or use beyond those provided to the general public.

# People participation

Effective park management relies ultimately on the skills and commitment of the people involved and the support they are given to perform their tasks. People are essential to the achievement of our vision, and while park rangers have played and continue to play a vital role in park care and maintenance, the wider community is also very important.

Without strong support from the community, it will be more difficult to maintain and enhance the parks. Greater Wellington will continue to value and support the significant and varied contributions that the wider community makes to regional parks and their management. Specific objectives and policies are outlined in this plan to provide for and support participation by the community and by Tangata Whenua.

# Planning for success

The complexity of the park network means that decision-making occurs at many levels. Planning and policy are important mechanisms for gathering information, identifying and integrating management decisions, and transparently documenting a course of action. They also ensure that similar issues are managed consistently across the network. Planning and policy provide opportunities for community and Tangata Whenua involvement in decision-making, and the input of key government agencies.

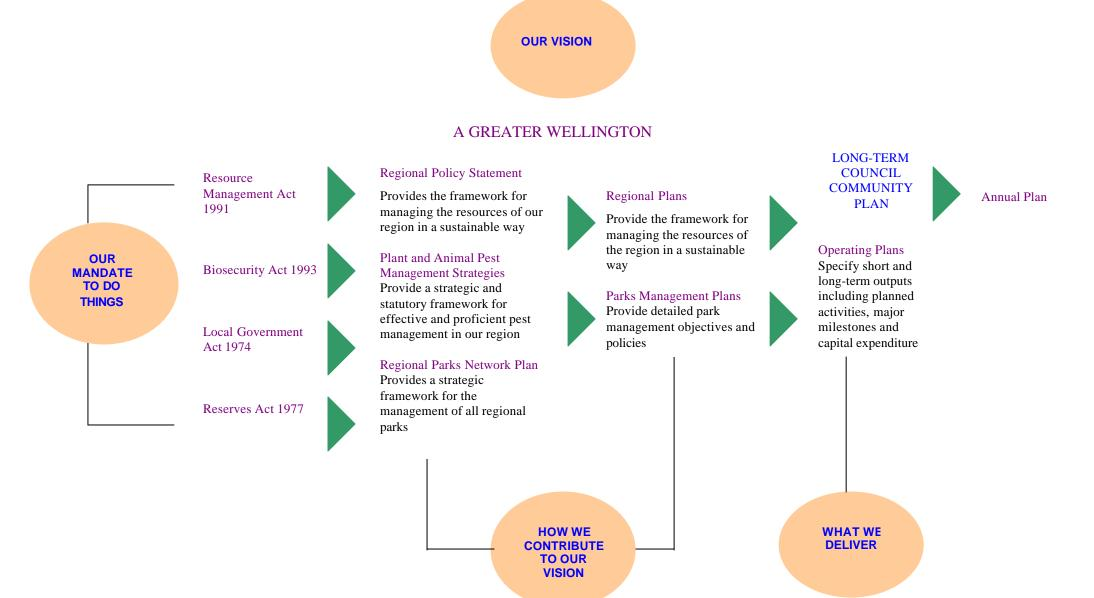
For convenience, the plan is divided into sections addressing key areas of policy (such as environment and use of the parks). However, it is important to note that none of these sections can be considered in isolation. The plan needs to be read and interpreted as a whole. For example, while the section on use of the parks provides objectives and policies for community, recreational and commercial opportunities and use, its objectives and policies need to be balanced against the other objectives and policies for protecting environmental and heritage values, and providing for community and Tangata Whenua participation.

WGN\_DOCS#149348 PAGE 21 of 89

<sup>&</sup>lt;sup>4</sup> Wellington Regional Council (2001). *Policy for Recreation and Tourism in Wellington Regional Council Parks and Forests.* 

# **Our planning process**

# Relationship to other Council plans and documents



PAGE 22 of 89

WGN\_DOCS#149348

Where planning and decision-making require choices between conflicting values, a process and criteria for deciding the way forward are also needed. Part B of this plan – Sustaining Community, Recreational and Commercial Opportunities and Use – outlines a range of factors for decision-makers to take into account when assessing the effects of activities and use that need to be considered on a case-by-case basis. Decision-makers are required to consider both the positive and negative effects of a proposed activity over time and undertake appropriate consultation with Tangata Whenua, the community and affected parties. These decisions are guided by specific policies such as Greater Wellington's Policy for Recreation and Tourism. This policy establishes a decision-making process and criteria for assessing applications for concessions (i.e. the right to undertake an activity in a park).

### Consultation to date

Over the past two years Greater Wellington has gathered a significant amount of information on community, stakeholder and Tangata Whenua views on the management of the regional parks and forests. This information has been collected as part of the review of the regional parks and forests management plans and visitor monitoring programme. Feedback was gathered through:

- a telephone survey of 700 people in the Wellington region and two focus groups with people who don't visit the parks
- initial submissions on the review of the regional parks and forests management plans in 2002 and submissions on the draft Regional Parks Network Management Plan in 2003
- reference groups with key users/interest groups (focusing on recreation, environment, heritage and commercial activities/values)
- a visitor satisfaction survey (biennial) carried out in February/March 2002 at Battle Hill, Belmont, Kaitoke, Queen Elizabeth, Pakuratahi and two new areas not included in previous surveys: Wainuiomata Recreation Area and Akatarawa Forest. This was a self-administering survey and involved completion of a short questionnaire. A total of 835 responses were received.

In addition, Iwi were consulted through a range of meetings, workshops and Greater Wellington's Ara Tahi Committee.

Together, this information provides a picture of community views, including those of both users and non-users of the parks and forests, which has been useful in drafting this and other plans.

WGN\_DOCS#149348 PAGE 23 of 89

Key points from the community feedback to date are:

- three-quarters of regional residents have visited one or more regional parks and forests in the past year
- people choose parks for their natural setting, good views and quiet or isolation
- people appreciate the diversity of environments and experiences available in regional parks
- the main activities undertaken in the parks are walking or running (including walking the dog), tramping, swimming, cycling and picnicking
- maintaining the natural setting and continuing environmental protection are of great importance to the community
- the protection of heritage sites was also important to many people
- common suggestions for improvement relate to:
  - greater environmental work including pest control and ecological restoration
  - new/improved facilities, particularly toilets, rubbish bins, seating and tracks
  - greater protection and promotion of heritage values
  - better management of conflict between users
  - greater promotion of the parks, but carefully managed to prevent over-use
- views are divided on whether Greater Wellington should allow for greater commercial use of the parks and forests
- there is support for continued/greater community involvement in the regional parks and forests
- there is strong support for ongoing protection of regional parks, forests and recreation areas.

The key theme arising from consultation with Tangata Whenua is their interest in being involved in the care and protection of the environmental and heritage values of the parks. Tangata Whenua have expressed a desire to practise the customary guardianship and care of the environment and natural resources, including the sustainable use of resources such as plants for weaving or medicinal purposes. Tangata Whenua are also interested in being more involved in the management of their cultural heritage within the parks, and providing information to the wider community about the Tangata Whenua history and heritage of the parks. Tangata Whenua interests are addressed in greater detail in Part C of this plan.


# **Section 2: The plan for Greater Wellington parks**



View north from hilltops in Belmont Regional Park (GREATER WELLINGTON REGIONAL COUNCIL)

WGN\_DOCS#149348 PAGE 25 of 89

Part A – Conserving our environment and cultural heritage



Indigenous Forest, Kaitoke Regional Park (ROB LUCAS)

WGN\_DOCS#149348 PAGE 27 of 89

# Sustaining our environment

# The importance of our environment

Our environment and the ecosystems within it are essential to our societies, our region and the planet as a whole. Human societies rely extensively on the natural environment for food, water, fuel and many other economic activities. However, what is not so often recognised is that natural ecosystems perform fundamental life supporting services that we are also dependent upon. These include the purification of air and water and the detoxification of wastes, regulation of climate, regeneration of soils, and the production and maintenance of biological diversity (biodiversity<sup>5</sup>). The adverse effects of human activities on these natural processes and resources are evident both globally and in New Zealand. For example forests serve an important role in regulating the water cycle and mitigating floods, drought and the erosive effects of wind and rain.

# Parks in context – our regional environment

The Wellington region has a diverse environment – from built-up cities to pasture lands and forest-clad mountain ranges, crossed by rivers and surrounded by sea. While the entire region has been modified to some extent, the environment ranges from being highly modified to having areas that have retained their natural, indigenous character.

As we have changed our environment, we have also affected the ecosystems within it. As a result of our activities there has been a drastic reduction in the biodiversity of native species and ecosystems in the region and the nation. In the Wellington region, as throughout New Zealand, we have had the most impact on lowland areas. While steep, mountainous areas were sometimes cleared, it was generally the flat lowlands that were modified. Through the clearance of indigenous forests, the draining of wetlands and the development of coastal areas, some ecosystems in the region – and the species living in them – are now very rare. This can be seen in Map 3 which shows pre-human land cover in the Greater Wellington region in comparison to that which remains.

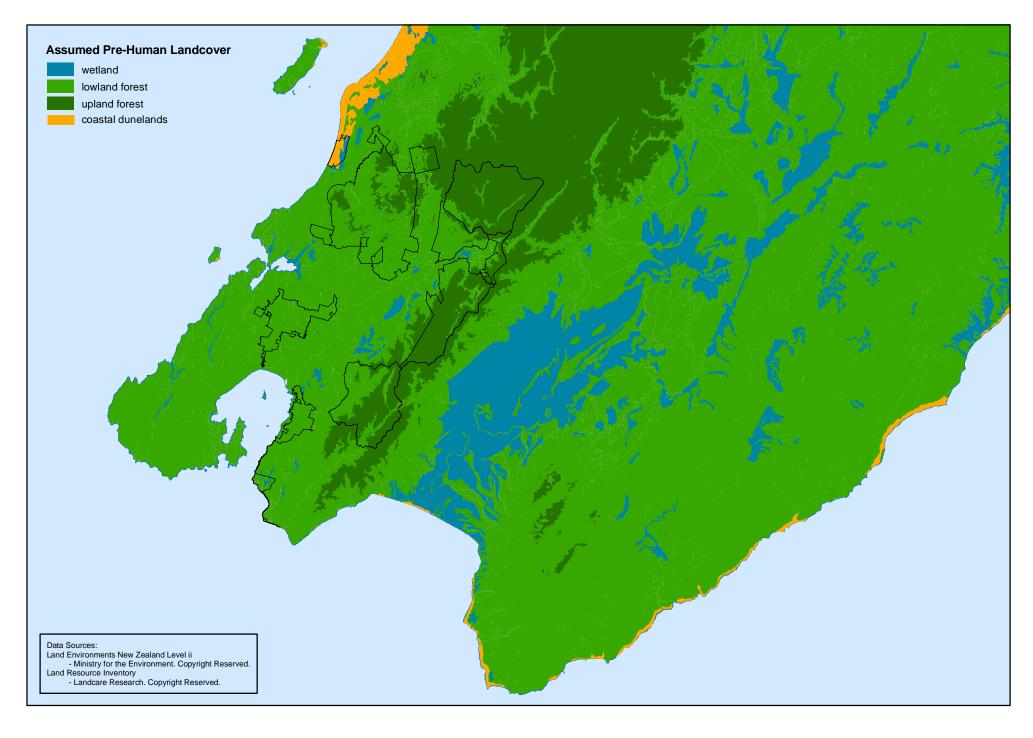
There are a number of factors that influence the significance and viability of our remaining ecosystems. These include:

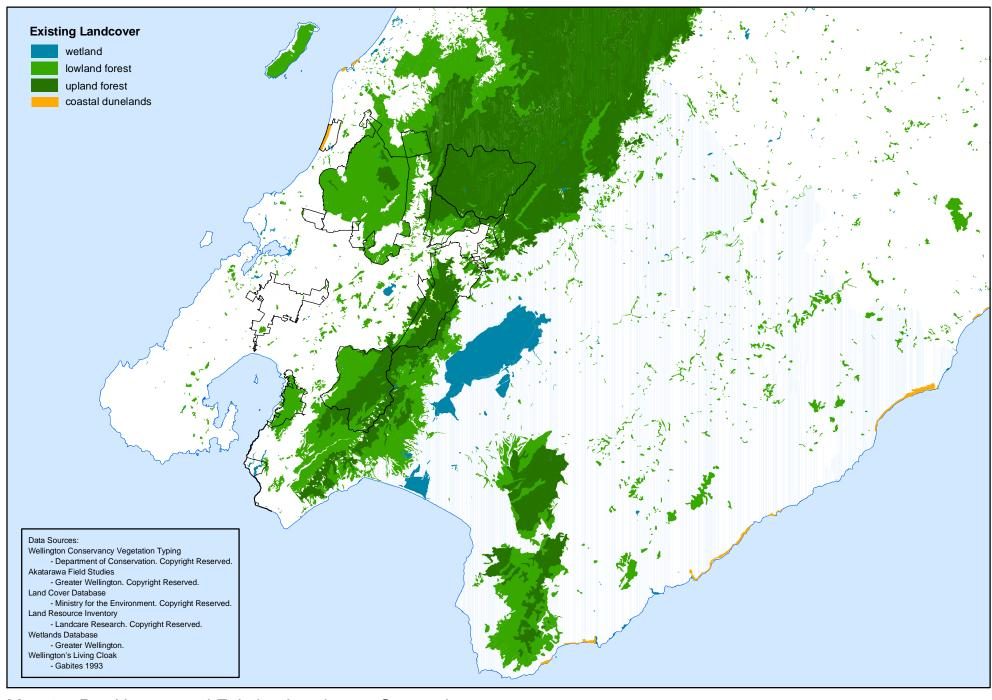
• **Size of the ecosystem** – Ecosystem viability and diversity increases as the size of a protected area increases. Indigenous species and the ecosystems in which they occur need space. For example a relatively common indigenous bird such as the tomtit will not be found in habitats of less than about 1,000 hectares. Larger areas can support greater biodiversity and have greater resilience to disturbance.

PAGE 28 OF 89

<sup>&</sup>lt;sup>5</sup> The United Nations Convention on Biological Diversity defines biodiversity as the variability among living organisms from all sources including terrestrial, marine and other aquatic ecosystems and the ecological complexes of which they are a part. This includes diversity within species, between species, and of ecosystems.

<sup>&</sup>lt;sup>6</sup> An ecosystem is a community of different species – plants, animals (including humans) and micro-organisms – interacting with one another and their surrounding environment. An indigenous ecosystem is one where significant elements are native to New Zealand.





Map 3 Pre-Human and Existing Landcover Comparison

- **Representativeness** A representative range of habitats and species is important. While some remaining ecosystems may only be small in area, they may nevertheless be significant as one of the few remnants in the region and contain rare or threatened species.
- Connectivity Species and ecosystems are interdependent. Connectivity is essential to ecosystem function. This relates not only to similar habitats, but also between habitat types. For example forests and wetlands cannot be considered in isolation when many species rely on aspects of both. Fragmentation and isolation of ecosystems detrimentally affects their viability.

Our forested mountain ranges are important as they protect large, connected ecosystems. However, the often small and isolated remnants of lowland ecosystems such as dunes, wetlands and coastal forest are also significant as the last remaining examples of such ecosystems and contribute to the representativeness of our remaining indigenous plants, animals and ecosystems. The linkages and connections between these areas matter too. Protected areas that link for example, the mountains to the sea, are critical to ensure the viability of many species and ecosystems. Much of the biodiversity that does remain has been seriously damaged by plant and animal pests, and continues to be at risk. Through land clearance and various land uses we have also affected the quality of our air, oceans, waterways and the life within them.

The Regional Policy Statement for Greater Wellington identifies the significant resource management issues for the region. These include water quality, demand for water, waste disposal and resultant pollution of land and waterways, erosion, air pollution, dependence on non-renewable energy sources, decline in the number, area, and quality of the region's ecosystems, and threats to the natural character of the environment.

The challenge now is to halt the decline in our indigenous biodiversity so that no more of our precious and unique native species are lost forever, and to minimise the adverse impacts of our activities on the environment.

# The regional response

The environmental and resource management issues faced by our region require an integrated approach. This means managing land, water, air, plants and animals for the contribution each makes, or the function each performs, in the living systems they make up. By sustaining these wider life-giving processes and natural cycles in as many places and ways as we are able, the environment will be managed sustainably and indigenous biodiversity will reappear. There are a number of ways that this is being worked towards in our region. While all are interwoven, there are two key strands.

# **Managing environmental effects**

The Resource Management Act 1991 and the *Regional Policy Statement* and *Regional Plans* aim to promote the sustainable management of natural and physical resources. Within our region, Greater Wellington, other statutory agencies, Tangata Whenua and the community work to achieve this aim. Along with other agencies, Greater Wellington has a role in managing the effects of activities on the environment to ensure its life supporting capacity and potential to meet the needs of future generations is sustained.

Beyond its statutory role, Greater Wellington has also developed Corporate Environmental Initiatives to demonstrate its commitment to carrying out its activities in an environmentally responsible manner.

WGN\_DOCS#149348 PAGE 31 of 89

# **Maintaining biodiversity**

Greater Wellington recognises the need to halt the continued loss of remnant areas, species and ecosystems. It has expanded its biodiversity programme to address the key ecosystem types that are recognised in the *Regional Policy Statement* as being depleted or under threat in the region:

- wetlands
- rivers and streams
- estuaries
- dunes
- lowland bush
- coastal escarpments
- marine ecosystems.

Each of these ecosystem types is addressed by Greater Wellington in different ways – through plans, strategies, and a variety of programmes and projects including the Wetland Action Plan and the Strategy for Achieving Riparian Management in the Wellington Region.

# Biodiversity within our regional parks

About 50% of the land within Wellington's regional parks is managed as natural ecosystems for its indigenous biodiversity values. Much of this contains ecosystems that are recognised in the *Regional Policy Statement* as being depleted or under threat and which are important in terms of their size, linkages and representativeness. Effective management of these areas means that they can make an important contribution to protecting and enhancing what remains of our indigenous ecosystems.



Beech with Mingimingi, Ridge Track, Kaitoke Regional Park (ROB LUCAS)

Kaitoke Regional Park contains large areas of indigenous forest that include unmodified podocarp/broadleaf forest. As can be seen in Map 3, this forest forms part of a large contiguous chain of forest which include the Tararua ranges and provide large areas of habitat for plants and animals. A nationally rare mistletoe and a diversity of birdlife are found in Kaitoke Regional Park. The Hutt and Pakuratahi Rivers and a number of small streams run through the Park and provide important habitats for native fish species and aquatic vegetation.

The Northern Block of East Harbour Regional Park includes a large area of remnant and regenerating indigenous forest including beech, rata and lowland podocarp forests with regionally significant species in gullies and hilltops, and a wide range of bird species. This block provides an important forest link from the inland mountain ranges to the sea in close proximity to the Rimutaka Ranges which in turn link to the Tararua ranges. The Lakes Block surrounds Lakes Kohangatera and Kohangapiripiri (managed by DoC), which are nationally significant wetlands and breeding areas for rare native birds. These lakes, Butterfly Creek and Gollans Stream contain native fish species such as the rare giant kokopu, while the area is home to rare coastal and swamp plants such as Desmoschoenus spiralis, Pimelia urvilleana, Crassula kirkii and Glossostigma diandrum.

Queen Elizabeth Park contains the last relatively unmodified coastal dune systems on the Kapiti Coast. It is home to small patches of rare coastal forest of mahoe, kanuka, kaikomako and ngaio. There is also a remnant stand of native bush containing kahikatea forest whilst adjoining lands containing one of the few wetlands remaining in the region which in turn contains rare native plants. A number of native bird species are also found in the Park, and the rare native fish – giant kokopu – is present in one of the streams.

Belmont Regional Park contains indigenous forest remnants in Korokoro Valley surrounded by regenerating indigenous forest. Other smaller remnants of indigenous forest exist throughout the Park. These are extremely important as some of the few remaining areas of lowland indigenous forest in the south-west of the region. A variety of native birds, lizards and freshwater native fish have also been recorded in the Park.

Battle Hill Farm Forest Park is home to an area of kohekohe forest and the regionally rare plant *Rhabdothamnus solandri*. Such coastal forest is now very rare within the region making this area important. Nationally threatened native fish have also been found in the Horokiri Stream catchment.

# Threats to environmental values in regional parks

Pest plants and animals<sup>7</sup> are a major threat to the preservation of indigenous ecosystems within the regional parks. Animal pests such as possums, deer, rodents and mustelids (such as ferrets) continue to weaken natural ecosystems and cause a loss of biodiversity. Pest animals impact by browsing on native plants – leaves, flowers and fruit – competing with native fauna for food, and in some cases preying on native fauna. Plant pests such as old man's beard have the potential to smother large areas of native forest. Other plant pests can interfere with the regeneration of indigenous ecosystems by competing for light and space, such as Spanish heath and boneseed. Insect or fungal invasions can also pose a threat.

WGN\_DOCS#149348 PAGE 33 of 89

-

<sup>&</sup>lt;sup>7</sup> For the purposes of this plan, pest plants and animals are defined as those plants and animals that can seriously affect the long-term survival of native species, the integrity or survival of natural communities, or the genetic variation within native species. This definition is not necessarily limited to those pest plants and animals defined as pests in the Regional Pest Management Strategy.

Natural hazards such as fire and erosion may also impact on environmental values by damaging or destroying natural communities of plants and animals.

Visitor activities, management actions or park developments can pose a threat to ecosystems by disturbing the habitat or species, impacting on soil or water quality.

# Sustainable management of regional parks

Just like the region as a whole, regional parks contain a mix of environments that contribute to their character and diversity. Those diverse environments will need to be managed in different ways. For example, the open pastures in Belmont and Battle Hill will be managed differently from areas of indigenous forest in Kaitoke Regional Park. Nevertheless, the management of all regional park land should contribute to the sustainability of our region. We aim to manage the regional parks through an approach that:

- recognises the complexity and interdependence of the environment
- recognises the character and dynamics of particular ecosystems
- seeks to manage the whole of the ecosystem rather than just some of its parts
- seeks to protect the life-supporting capacity of ecosystems.

While most of our environmental management resource and effort goes into protecting the areas of high ecological value, we also maintain service levels for modified areas by, for example, undertaking pest control across the entire network.

The Parks and Forests Department has developed an Environmental Management System which sets out specific objectives and targets to assist us in improving our environmental performance. Through this system we aim to identify and implement environmental best practice in our activities. For example this includes looking at our land uses, fuel consumption, use of various chemicals and our pest control techniques to ensure that we are minimising our adverse effects on the environment. When assessing proposed activities and uses within the regional park we also consider their environmental effects and the extent to which they can be avoided, remedied or mitigated.

Our Environmental Asset Management Programme sets out the priorities and strategies for managing the ecological values within the parks. The Programme establishes services levels for these areas and uses nationally recognised protocols for forest health monitoring.

# Management of areas of high ecological value

Ecosystems of high value:

- a) Are representative of the region's indigenous biodiversity.
- b) Are regionally or nationally rare or vulnerable.
- c) Have special features such as regionally or nationally rare or vulnerable or unique species, populations of species known or likely to be valuable as a genetic resource, an unusually high diversity of indigenous species, unique or unusual geological features, or special cultural or spiritual values.
- d) Are, or have the potential to be, significant areas of indigenous vegetation or significant habitats of indigenous fauna<sup>8</sup>.

-

<sup>&</sup>lt;sup>8</sup> These criteria are based on those from the *Regional Policy Statement* (Ecosystems policies).

Areas of high ecological value will be managed primarily to protect and enhance these values, sustain their life-supporting capacity and contribute to the region's indigenous biodiversity. We will seek to protect what remains of indigenous ecosystems and communities and, where appropriate, restore them to a sustainable and natural condition. Protection means attempting to prevent any further damage to the existing ecological values, while restoration is about enhancing or improving ecological values.

There are many choices to be made about what an area's "natural state" is, and what it should be "restored" to. In some areas, protection from pests may be enough to restore an area to a more natural state. In others, a more intensive programme of ecological restoration or active species' management may be required. The level of intervention required will depend upon the priority of the ecosystem and its ability to restore itself.

# Management of modified areas

Parks include a range of modified environments such as pastoral farms, exotic tree plantations, visitor service areas and grassed picnic areas. These areas are important to the parks' character and provide many significant recreational opportunities. Consequently, these areas will be managed primarily for their sustainable use, and the policies that will often be most relevant to them are found in Part B of this plan – Sustaining Community, Recreational and Commercial Opportunities and Use.

Modified areas such as farms can also include small remnants of native bush or streams and rivers that will be managed for their ecological values. Where appropriate, they may be restored to a more indigenous state and/or used to develop ecological corridors between areas of high ecological values.

# Monitoring results

We need information to ensure that we are managing the high-value park ecosystems in the best possible way, contributing towards the desired results, and using our resources wisely. To do this we monitor a wide range of factors including health of ecosystems, viability of populations of threatened species, changes in plant pest, invasive plant and animal pest populations over time, environmental enhancement and the achievement of our Environmental Asset Management Program. Together with the information gathered by DoC, other researchers, Tangata Whenua and the community, this helps us to see how our environment is changing over time, and how effective our management is (see Part D for further information).

WGN\_DOCS#149348 PAGE 35 of 89

# **Objectives**

- A. Regional parks provide examples of best environmental practice and advocate such practice to the public.
- B. Indigenous ecosystems of high ecological value in the regional parks are actively protected and appropriately managed.
- C. The area and biological quality of all types of indigenous ecosystems are increased.
- D. Both indigenous and modified ecosystems within the parks are healthy, their life-supporting capacity is sustained, and they contribute to good-quality water, air and soil.

# **Policies**

# Sustainable management

- 1. To advocate and demonstrate best environmental practice throughout the management of regional parks
- 2. To minimise the effects of park management on the environmental values of the regional parks and surrounding environments.
- 3. To assess the environmental effects of all proposed activities and uses of regional parks in order to avoid, remedy or mitigate these effects.

# Ecosystem protection and enhancement

- 4. To protect, enhance, and where appropriate restore, indigenous ecosystems within the regional parks.
- 5. To prioritise indigenous ecosystems within the parks for protection, enhancement or restoration that 9:
  - are currently or are likely to be under a high degree of threat
  - are representative of the region's indigenous biodiversity
  - are regionally or nationally rare or vulnerable
  - have special features such as regionally or nationally rare or vulnerable or unique species, populations of species known or likely to be valuable as a genetic resource, an unusually high diversity of indigenous species, unique or unusual geological features, or special cultural or spiritual values
  - are, or have the potential to be, significant areas of indigenous vegetation or significant habitats of indigenous fauna.

-

<sup>&</sup>lt;sup>9</sup> These criteria are based on those from the *Regional Policy Statement* (Ecosystems policies).

- 6. Protection, enhancement or restoration may include:
  - pest plant control
  - pest animal control
  - fencing
  - removal of stock
  - riparian management
  - re-introducing plant and/or animal species
  - planting buffer zones in appropriate indigenous vegetation
  - restoring physical features (such as waterways)
  - control of recreational and commercial use
  - fire control.
- 7. To base the nature and level of protection or enhancement upon the values of the ecosystem and its ability to restore itself, and the other key values of the area (such as recreational values).
- 8. To allow for natural regeneration of modified or degraded native ecosystems where they are likely to regenerate without active intervention, e.g. where there is a local seed source and the ecosystem has the capacity to restore itself.
- 9. When restoring areas, to use plants sourced from the local ecological district wherever possible.
- 10. When assessing and implementing enhancement and restoration projects, to also consider:
  - opportunities for planting species that may be used for social and cultural purposes such as for medicinal uses and weaving, and plants of significance to Tangata Whenua
  - the contribution the area could make to ecological corridors within the region
  - the level of public support and involvement.
- 11. As far as practicable, to maintain the native ecosystems of waterways and minimise threats to the water quality and quantity in rivers, lakes and wetlands in regional parks.

### Pest Plants and Pest Animals

- 12. To actively control pest plants and pest animals in regional parks to allow for the recovery of indigenous ecosystems and sustain their life-supporting capacity.
- 13. To base pest plant and pest animal control on the:
  - vulnerability and ecological value of the ecosystem under threat
  - nature and extent of the threat posed
  - distribution and size of the pest population
  - requirements of the Regional Pest Management Strategy<sup>10</sup>.

WGN\_DOCS#149348 PAGE 37 of 89

-

<sup>&</sup>lt;sup>10</sup> Although we intend to go beyond these requirements to control any pests of a high priority based on the other three factors listed in policy 13.

- 14. To take all practicable steps to prevent new pest plant and pest animal infestations and to survey regularly for new infestations.
- 15. To control pest plants and pest animals using the most efficient and effective techniques available. Assessments of effectiveness will take into account the adverse effects on non-target species, the environment and human health.

### 16. To monitor the:

- locations, nature and extent of pest plant and pest animal infestations in regional parks
- results of pest plant and pest animal control operations in terms of the distribution and size of the pest population
- ecological outcomes of pest plant and pest animal control.
- To ensure that the management of pest plants takes into account the need for a restoration plan for the area, to prevent re-infestation of weed species.

# Introduced Plants

- To plant introduced plants<sup>11</sup> where:
  - they have a specific purpose or amenity value in accordance with the management objectives of the area; and
  - the area has low indigenous ecological values; and
  - they pose a low threat to indigenous ecosystems.
- 19. To enable existing introduced plants to be removed for ecological purposes, except where they:
  - are of historical or cultural significance; or
  - are acting as a "nurse crop" for native species; or
  - have a high amenity value; or
  - are necessary for farming or forestry activities; or
  - provide another important facility such as erosion control or protection of heritage features.

# Information, Research and Monitoring

- To increase understanding of ecosystems of high ecological value within the parks through research and information-gathering.
- To encourage a greater awareness within the community of the range and 21. significance of ecosystems in the parks.
- 22. To acknowledge and incorporate Maori ecological knowledge and values in the management of regional parks.

<sup>11</sup> Introduced plants are those that do not naturally occur in a particular area. This can include plants from other countries and plants from other areas in New Zealand. For example, pohutukawa are native to the northern areas of the North Island but not to Wellington.

# Maintaining diverse landscapes

# Regional landscapes

The landscapes of the Wellington region provide a backdrop to our communities, be they the high rises, houses and hills around Wellington harbour, the green forested mountains of the Rimutaka Ranges, or the river flats of the Hutt Valley or Wairarapa.

# What is landscape?

The landscape is essentially a combination of landform, land cover and land use. Landform is the soil and rocks shaped by geological and natural processes over time. It is the shape of the land, and includes rivers, lakes and wetlands. The land could be covered by asphalt and buildings, or lush natural forests. Human activities may leave a mark on the land – from the small and temporary to the large and long lasting.

Landscape is also about values, stories and people. Particular landscapes can conjure up intense feelings. Landscape has aesthetic, cultural and personal values. For Tangata Whenua, the land and the landscape represent many things including ancestors and their activities, history and genealogy.

Landscape, environment and heritage are all closely intertwined. Landscape is the combination of the natural environment and human interaction with it. Therefore management of landscape requires management of the natural and physical resources which make up landform, land cover and land use in a holistic way. Each of these aspects needs to be managed to protect their contribution to the total landscape. For example a river may be managed to protect its ecological or recreational values, but its contribution to landscape needs to be considered in decisions about is use and management.

# Landscape values of the regional parks

Regional parks contain some diverse and important landscapes that are enjoyed by park visitors and by many people who may never set foot in the parks. For example, the hills of Baring Head and Belmont Regional Park are significant features of the Wellington harbour landscape. The forested valleys and hills criss-crossed by streams and rivers in Kaitoke Regional Park contribute to the landscape values of the Hutt Valley. The open coastal dunes of Queen Elizabeth Park and the colonial homestead and farm at Battle Hill Farm Forest Park also protect disappearing landscapes and settings in our region.

The regional park landscapes contain many interesting and important landforms and discrete geological features<sup>12</sup>. East Harbour Regional Park contains the nationally significant raised beaches at Lakes Kohangatera and Kohangapiripiri and marine terraces at Baring Head. Of regional geological significance are the peneplain remnants, solifluction deposits and block fields within Belmont Regional Park and the sand dunes at Queen Elizabeth Park.

WGN\_DOCS#149348 PAGE 39 of 89

\_

<sup>&</sup>lt;sup>12</sup> The geological sites and landforms ranking system is based on Geological Society's inventory system. This system ranks three levels of significance – International, National and Regional.

# Our changing landscape

Landscapes are not static but continue to change over time in response to natural processes and human activities. Natural processes such as erosion and flooding can substantially alter the landscape, while human activities ranging from urban development and roading through to clearance of vegetation for farming can also cause major changes.

People's perceptions of landscape and changes to it vary greatly. Many of the landscapes we now value have been extensively modified by humans. For example, the open grasslands and rural character of Queen Elizabeth Park, Belmont Regional Park and Battle Hill Farm Forest Park are all the result of significant changes to the landscape through the clearance of vegetation and the construction of buildings, roads, and other services. However, they still contribute to the region's sense of character and landscape. Therefore it is important to identify the landscape values within each regional park and ensure that they are managed appropriately.

Policies for landscape management need to relate to the management of the processes of change rather than the preservation of an appearance at a particular point in time (although some landscapes may be particularly sensitive to development and may require some type of protection).

Landscape policy also needs to take account of people's relationships with landscape and its connection to their wellbeing. We therefore need to take account of human values as well as ecological values. So while landscape management is primarily concerned with managing the interaction of resources, managing the visual amenity of a landscape is an important aspect.

Regional parks are places where sustainable activities will be encouraged. Some of these activities may have effects on the landscape which need to be balanced against their other benefits. For example, a sustainable activity such as windfarming which can contribute to New Zealand's renewable energy supply may have some landscape effects but should be encouraged in areas where it does not cause major environmental damage.

The plan does not prevent the use of landscapes and geological features but protects them from inappropriate development and use. In determining the appropriateness of any use considerations will include the values that make those features important.

Park specific plans will identify the essential landscape values of each park and how they will be managed.

# **Objectives**

- E. The regional parks network will contribute to a diverse range of landscapes within the region.
- F. Specific landscapes and geological features of particular significance within regional parks will be protected from inappropriate development and use.

# **Policies**

- 23. To recognise and take account of the landscape values of regional parks in their management, use and development.
- 24. To manage the use, development and protection of landscapes of significance to Tangata Whenua.
- 25. To identify the specific landscape values of each regional park and their management in the relevant park specific management plan.
- 26. To identify key development nodes in each park where facilities and structures will be maintained and developed.
- 27. To avoid, remedy or mitigate the adverse effects of use and development of landscapes, landforms, natural and geological features.



Pencarrow Head, East Harbour Regional Park (SYD MOORE)

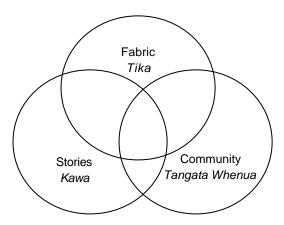
WGN\_DOCS#149348 PAGE 41 of 89

# **Protecting cultural heritage**

# What is cultural heritage?

Cultural heritage provides a living record of history which includes landscapes, important moments in the development of communities, peoples, tribes and the nation, the joys and sorrows of individuals, and the stories of our connection with places. Cultural heritage conservation in parks is sometimes regarded as the protection of historic places and objects of obvious heritage significance such as historic buildings or dams. But is much more than that! It is a dynamic process based on keeping alive associations with place, as well as protecting specific sites and structures.

DoC has developed a useful model that describes heritage in both Maori and European terms as an intersection of three key components.



Tangata Whenua concepts of heritage are based on the directions of tikanga (custom and culture) and include:

- Kawa traditional expressions
- Tika customary practices
- Tangata Whenua community and culture.

# The European model includes:

- Stories memories, archives, images etc
- Fabric the physical material of the heritage land, structures, places, artefacts
- Community includes the community's perceptions, experience and skills.

# The diversity of heritage

Heritage is diverse and may be tangible, intangible or a combination of both. Tangible heritage includes land, landforms, buildings, structures and archaeological sites. Intangible heritage includes stories, sites of significance and associations with place. Natural features such as springs, swamps and streams may also be associated with traditional activities or have particular historical or cultural significance. Any or all of these cultural heritage types may also be considered to be wahi tapu (sacred places) or wahi taonga (treasures) of the Iwi, Hapu or Whanau concerned, based on the dictates of tikanga.

# Legal protection of heritage.

The Historic Places Act 1993 (HPA) promotes the identification, protection, preservation, and conservation of the historical and cultural heritage of New Zealand. The Act protects all archaeological sites which are defined as places associated with human activity or a shipwreck that occurred before 1900, where there may be evidence relating to the history of New Zealand. Archaeological sites in New Zealand include Maori pa sites, remains of cultivation areas and gardens, middens, rock art sites, roads, shipwrecks and other historic sites containing evidence of whaling, trading, gold mining or other activities.

In many instances physical evidence of archaeological sites may not show on the surface, however, they are by definition physical and tangible, and can be observed and measured. Archaeological sites have statutory protection whether or not they are known and recorded. An authority from the Historic Places Trust is required to destroy, damage, or modify any archaeological site.

The Historic Places Trust may also register historic sites and areas or wahi tapu sites and areas under the Act<sup>13</sup>. The purpose of the register is to inform the public and landowners of historic places, historic areas, wahi tapu and wahi tapu areas and assist their protection under the Resource Management Act 1991. The register does not confer any extra status or protection on the sites. HPA registration is not the same as the New Zealand Archaeological Association (NZAA) database of recorded sites. While the NZAA database (CINZAS) has a large amount of listings (over 51,000) it is primarily a location record.

Tangata Whenua cultural heritage is protected as a "matter of national importance" under section 6(e) of the Resource Management Act 1991. Wahi tapu are also protected through the Historic Places Act 1993, and the Te Ture Whenua Maori Act 1993 if they are designated as Maori reserves. The Antiquities Act 1975 protects all pre-1902 Maori artefacts that have been discovered since 1976 and sets out processes to establish their ownership.

Protection of heritage may also be offered by District and Regional Plans prepared under the Resource Management Act 1991 (including but not limited to archaeological sites, heritage sites and wahi tapu).

WGN\_DOCS#149348 PAGE 43 of 89

\_

<sup>&</sup>lt;sup>13</sup> A historic place, in the terms of the HPA, means "any land (including an archaeological site) or any building or structure that forms part of the historic and cultural heritage of New Zealand" while a historic area is a collection of such sites. The Act defines wahi tapu as "a place sacred to Maori in the traditional, spiritual, religious, ritual, or mythological sense" while a wahi tapu area is a collection of such sites.

Greater Wellington will take a broad approach in managing heritage values in regional parks. Heritage values in regional parks will be managed and protected to meet all legislative requirements. However, we intend to apply our objectives and policies to all heritage values in regional parks, not only those protected through legislation or regional or district plans.

# Heritage values in the parks

The regional parks contain many heritage features.

Parts of East Harbour Regional Park have significant heritage values. There are many signs of Maori occupation evident in the Park. Around the lakes at Pencarrow are stone walls, midden sites, dendroglyphs and cultivation sites. The Park also contains an important route used by Maori and early European settlers from Lowry Bay to Wainuiomata. There are several shipwrecks on the edges of the Park and, possibly as a result of this, the first lighthouse in New Zealand was built at Pencarrow in 1859.

Queen Elizabeth Park is also rich in heritage. The area has been used extensively by Maori up to the present. There are many remains of Maori occupation from previous times including pa sites, midden sites, cultivation sites and urupa. The area was home to both Maori and pioneer coach routes along the coast. United States Marines had a camp site in the park during World War II. The Park also contains a tramway museum.

Battle Hill Farm Forest Park is so named because it is the site of the last battle between Maori and the Crown in the region in 1846. The Park contains a colonial homestead, cottage, woolshed, stockyards and gravestones. The area may also have been a Maori route along the ridge from Abbotts Trig.

Areas of Belmont Regional Park were important routes for Maori and later European settlers. In years gone by, the area was used for water collection and the Korokoro dam and weir built in 1903 still remain. There were also flour and woollen mills in the 1800s. The hills in Belmont were used extensively during World War II for defence purposes, and many ammunition magazines remain there.

The history of logging in the area of Kaitoke Regional Park is evident through the old logging tramlines and sawmill sites. The area has been used for water supply for some time and the Kaitoke weir, flume bridge and aqueduct tunnel attest to this. The remains of an old homestead are evident at Te Marua in Kaitoke Regional Park.

# Challenges for managing heritage values in parks

#### **Identification and information**

One of the key challenges in protecting heritage values is to identify those that exist. Assessing and recording heritage sites and values are crucial first steps. Alongside that, gathering information, knowledge, stories and memories brings life, context and history to the site or item. Where we can't maintain features, such as where they are being destroyed through coastal erosion, we can at least gather information about them.

The information that exists or is collected needs to be used appropriately – which means being provided to the public in some cases, and restricted in other cases where it is private or sensitive. This includes ensuring any information relating to Tangata Whenua cultural values is managed according to protocols and processes established by Tangata Whenua.

#### **Protection**

Protecting the fabric of heritage from physical damage – through decay, disaster or human activities – is the next important step. For example, improving access, increasing visitor numbers or providing information to the public about the existence of heritage sites could lead to increasing use of and pressure on areas, or potentially increasing vandalism. Some forms of recreation can damage heritage features through physical impact on the environment.

Environmental restoration projects can also have an impact so we need to ensure that heritage sites are not being damaged and features that should be accessible do not become obscured, e.g. through planting over the top of heritage features. Natural hazards pose a risk. Coastal erosion is occurring in Queen Elizabeth Park and as a result many archaeological sites are being exposed. Animals (pests and stock) can also cause damage to heritage features through browsing and land disturbance and need to be managed in areas where they pose a threat. Pest plants can either cause damage to heritage sites or in some cases protect them from erosion.

Currently, we have conservation plans for our built heritage and structures, but not for archaeological sites or heritage areas. We need to develop policies and plans for how best to protect these other areas.

The framework for conservation of heritage buildings is the ICOMOS New Zealand Charter for the Conservation of Places of Cultural Heritage Value. Conservation processes in the Charter are: "Non-intervention; maintenance; stabilisation; repair; restoration; reconstruction; adaptation; and interpretation." The selection of appropriate conservation levels is based on: "Retention of authenticity; retention of heritage values; minimum and reversible interventions; and complete documentation." Our policies and practices are based on this Charter.

#### **Community involvement**

Relationships with, and celebrations of, heritage occur in communities of people. Consequently, one of the most important aspects of protecting cultural heritage is the involvement of the community. Cultural heritage is an important social and educational resource.

# Tangata Whenua Kaitiaki

Greater Wellington will work with Tangata Whenua to ensure that areas and values of significance are appropriately protected. Cultural heritage management involves Tangata Whenua as kaitiaki or guardians of their own cultural heritage, according to tikanga.

#### The challenge

The challenge is to care for and present the historic and cultural heritage values of the parks in a manner that recognises and respects the links, both past and present, between the land and its people.

WGN\_DOCS#149348 PAGE 45 of 89

# **Objectives**

- G. Significant heritage values and features in the parks are identified and protected and interpreted, presented and promoted to the community.
- H. Knowledge, history and stories relating to heritage values in the parks are preserved.
- I. Tangata Whenua are appropriately involved in the management of their cultural heritage.
- J. The community has an understanding and appreciation of the significant heritage values of the parks and is involved in heritage management, and the parks contribute to the community's sense of place in the region.

#### **Policies**

#### *Information gathering*

- 28. To identify, protect and preserve information and knowledge related to significant heritage sites and values of the parks:
  - according to national standards and Tangata Whenua tikanga
  - having appropriate regard to relevant privacy issues and cultural requirements.

#### Management and protection

- 29. To manage historic and cultural heritage features based on their significance and the level and urgency of threat to them.
- 30. To ensure assessments of the "significance" of features take into account:
  - age, rarity and representativeness
  - the nature and level of information available about the features
  - the historical, social, architectural, archaeological, cultural, educational and scientific value of the features
  - whether the features are collective, i.e. part of a wider historical and cultural complex and/or encompassing a number of heritage features.
- 31. To develop conservation plans for significant heritage features as appropriate.
- 32. To restore or enhance degraded heritage areas or features where possible and appropriate.
- 33. To adhere to nationally established procedures where historic and cultural heritage features or artefacts are unearthed (e.g. those established by the Historic Places Act or Antiquities Act).

# Interpretation

- 34. To actively inform the public about the heritage values of parks through interpretation, information and events.
- 35. To present and interpret significant heritage values to the community, except where they may be:
  - at risk from damage or vandalism through increased knowledge or access
  - particularly sensitive areas such as grave sites or wahi tapu, for which greater information and public access could degrade the areas physically or spiritually.

Working with Tangata Whenua in the management of historic and cultural heritage

- 36. To manage sites of significance to Tangata Whenua in a manner determined through consultation, taking into account:
  - nationally and locally established protocols relating to the management of cultural artefacts or human remains
  - Tangata Whenua determination of the disclosure or non-disclosure of sites and information
  - repatriation of artefacts to Tangata Whenua in accordance with the Antiquities Act.

# *Involving the community*

- 37. To work with relevant community groups and historical societies to identify, assess and interpret historical and heritage sites.
- 38. To encourage a greater awareness of the range and significance of the cultural heritage values and features of the regional parks within the community.



Korokoro Dam (built 1903), Belmont Regional Park (SYD MOORE)

WGN\_DOCS#149348 PAGE 47 of 89

Part B – Sustaining community and recreational opportunities and use



Feeding the chickens at Battle Hill Farm Forest Park (GREATER WELLINGTON REGIONAL COUNCIL)

WGN\_DOCS#149348 PAGE 49 of 89

# **Providing opportunities**

Parks are for people. While we must protect the important environmental and cultural heritage values of parks, they exist to be used and enjoyed by the community. Regional parks are important recreational and community resources providing diverse, accessible, open spaces and recreational opportunities near to the urban centres. Regional parks provide for a wide range of uses including recreational, community, educational, commercial, and Tangata Whenua customary uses.

#### Recreation and relaxation

Parks are popular places to visit to take small or long walks, or engage in more adventurous activities such as mountain biking. Each park has its own characteristics and provides different opportunities for visitors, with diverse settings from open hilltops to dense forests and coastal dunes. The aim in regional parks is to balance the need to provide for facilities and recreational activities with the protection of the environment and heritage values.

# Community activities

Parks can be a space for community activities and events such as sports, clubs or social events. Parks host community fundraising events, group picnics and walking groups. People can also get involved in the parks through planting trees with a local care group or being part of a vintage machinery club that restores and cares for heritage items in the parks.

#### Education and research

The parks are used extensively for education. Many school children visit the parks to learn about the environment or participate in planting days. Many individuals and educational institutions also carry out research into the ecological or heritage values of the parks.

# **Customary Maori activities**

The continued practice of customary activities sustains the culture, values and traditional knowledge of Tangata Whenua. Customary practices of guardianship, stewardship and customary use of natural resources are part of the relationship that Tangata Whenua have with the land. Greater Wellington has a role to play by working with Tangata Whenua to identify practical opportunities for the expression of customary practices and the sustainable management and use of the parks.

# Hunting and gathering

The parks provide opportunities for hunting, fishing and collecting natural materials for food or arts and crafts. These activities are important to many people for social, recreational and cultural purposes and can be provided for within a framework of sustainable management. Greater Wellington also receives requests from people wishing to collect seeds to grow native plants. This is generally on a non-commercial basis, although we sometimes receive requests from commercial growers.

# Land management

Farming or grazing of park lands is sometimes used as a management tool to maintain open spaces. It can also provide an income stream to contribute to the management of the parks.

#### **Tourism**

Regional parks form part of a wider network of recreation and tourism opportunities within the region. They provide opportunities to highlight the region's environment, history and cultural heritage within the tourism market. Visitors can experience these values first hand by undertaking a range of activities within the parks according to their interests and abilities. Regional parks also host community, sporting and cultural events that can draw people from around the country and overseas, thereby contributing to tourism within the region.

# Commercial

Parks also provide for commercial activities as appropriate. A number of commercial operators provide a range of services within the parks – including outdoor recreation and guided tours. The parks are also becoming increasingly popular sites for filming. These commercial activities not only provide direct returns to Greater Wellington to help run the parks, they also contribute to the broader regional economy. Renewable energy production may be considered in this context.

# Current uses of regional parks

Table 2 indicates some of the key uses of each of the parks:

Table 2: Key uses of Wellington's regional parks

Park	Current Recreational Opportunities	Other Current Uses
Battle Hill Farm Forest Park	Used by picnickers, campers, walkers, cyclists, runners and horse riders. Regionally important for horse riding. Schools use the Ken Gray Education Centre. Battle Hill has approximately 70,000 visits per year.	Farming/Grazing Network utilities St Bernard's College Woodlot
Belmont Regional Park	Used by picnickers, walkers, trampers, cyclists, runners and horse riders. Some camping. Regionally important for mountain biking. Belmont has approximately 100,000 visits per year.	Confidence course Network utilities Farming/Grazing
East Harbour Regional Park	The bush tracks from Wainuiomata Hill to Days Bay and to Butterfly Creek are well used by walkers, trampers and runners. The Pencarrow coastal road is used by walkers, trampers, cyclists and runners and visitors to the lighthouse. Estimated over 100,000 visits per year.	Network utilities
Kaitoke Regional Park	Used by picnickers, campers, walkers, trampers, swimmers, anglers, rafters and canoeists. Provides access to Hutt Water Collection Area. Some hunting. Regionally important for picnicking. Kaitoke has approximately 100,000 visits per year.	
Queen Elizabeth Park	Used by picnickers, campers (motor camp), walkers, horse riders, swimmers, surfers, anglers and sports events. Tram rides at MacKays Crossing. Regionally important for picnicking. Queen Elizabeth Park has approximately 300,000 visits per year.	Model aircraft club Farming/Grazing Guided horse riding Kennel club

WGN\_DOCS#149348 PAGE 51 of 89

# Managing use to protect values

#### Future influences on use

Many changes in society could influence the future use of, and demand for, regional parks. We have considered some of the possible future influences on the use of parks, and what effect they might have.

Population changes in the region in the next ten years are expected to be moderate and should not place undue stress on parks beyond what is currently experienced in peak use periods in key park locations. However, a more diverse population may lead to changes in the way park visitors are consulted and communicated with.

Changing work patterns mean that greater use of the parks may be expected mid-week and in traditionally non-peak times. Increasingly busy lives and a multitude of potential activities may lead to an increased demand for shorter walks. An ageing population is likely to reinforce these trends and lead to greater:

- use by walking groups
- demands for disabled access
- pressure on accessible areas such as Queen Elizabeth Park (and walks in urban/urban fringe areas).

Recent years have seen a decrease in organised sport and a corresponding increase in individual, less formal sports such as walking, running and biking. The "leisure industry", including tourism, is now a major part of the economy and likely to continue growing. This may lead to more applications for concessions to carry out commercial recreation and tourism in the parks.

Throughout the community there is an increasing awareness of the environment and concern for environmental quality. Use of the parks for environmental education of the community has increased over recent years, and may continue to do so.

Trends in regional parks and forests include increasing demands for guided walks and interpretation, motorised recreation, and the use of the parks for large events and festivals. Over recent years filming activity has increased and it is now the most significant commercial activity in the regional parks and forests.

Tangata Whenua are likely to play a greater role in park management, particularly as Treaty claims in the Wellington region are settled. Greater Tangata Whenua involvement and acknowledgement of traditional customs, knowledge and interests will also enhance park experiences.

#### Managing use

As natural places and open space become rarer with increasing urbanisation and development, the challenge for park management is to balance use with the protection of natural and cultural heritage values.

Therefore, when assessing the appropriateness of activities and uses in regional parks, we will:

- encourage activities and uses that are sustainable or enhance a sustainable region
- discourage or prohibit activities and uses that are unsustainable or detract from a sustainable region.

Where environmental or heritage values are high (e.g. in areas of native bush or archaeological sites), areas will be managed primarily to protect those values, and social and economic activities will be more constrained. Where environmental and heritage values are lower (e.g. in modified grasslands, areas of low heritage value), areas will be managed primarily for sustainable use, and social and commercial activities will be less constrained.

The use and development of the parks and the resulting effects will be monitored over time. It will be important to assess the impacts of all use and development in social, environmental and recreational terms (see Section 3 for more information).

# Types of activities

This network management plan identifies activities and uses that are allowed, managed, restricted or prohibited across all regional parks. Park-specific plans will identify any additional restrictions or specifications required in each park.

#### **Allowed activities**

These are largely informal, unstructured activities that are traditionally associated with parks. They have a low impact on park values and other users and need few restrictions. They are acceptable in most parks and will only be restricted where necessary to: protect environmental, cultural or heritage values; protect the health and wellbeing of visitors; facilitate park operations; and provide for the enjoyment of other users. These activities do not require the use of services or facilities other than those provided to all park users. Examples include walking, running, and swimming.

Allowed activities that may be restricted to protect environmental and heritage values and other users are dog walking, horse riding and mountain biking. These activities will be allowed where they do not adversely affect other users or park values.

Dogs are an important part of many people's recreation in parks, but they can cause problems in certain circumstances if they are not properly controlled. Dogs will be allowed where they do not pose a threat to other users, livestock or indigenous fauna. This may require dogs to be leashed in designated areas or prohibited from some areas.

Mountain biking and horse riding are also allowed with certain restrictions for the protection of health and safety and environmental values. In wide open spaces such as grazed farmland we can cater for walkers, mountain bikes and horses on the same tracks without adverse effects on other users. This allows us to provide many different recreational opportunities within the same area, maximising the use of parks. Wide, open tracks give users the space to avoid close contact and the visibility to change speed and route. However in narrower or more closed tracks such as forested areas we may need to limit mountain bikes and horses because of conflict with other users. Horses can also introduce pest plants through their droppings so their access to areas of high ecological value will be limited.

# Managed activities

Permits or permission are required for managed activities. They generally need to be carried out in a specific location, which may involve the temporary exclusive use or occupation of an area or resource and/or could adversely affect natural and cultural resources or other park users. This category includes activities such as camping and hunting of introduced animals.

Permits are issued to avoid over use or conflict between users and will be issued unless the area is fully booked or allocated. Specific restrictions may apply.

WGN\_DOCS#149348 PAGE 53 of 89

#### **Restricted activities**

Restricted activities are those that are not specifically "allowed", "managed" through a permit system or expressly "prohibited". Restricted activities include those that may involve the exclusive use of an area for an extended period of time, require the development of permanent structures and buildings by anyone other than Greater Wellington, commercial activities, large scale events and a range of other uses.

We have made a generic assessment of the sustainability and appropriateness of allowed, managed and prohibited activities across the network as a whole. However, restricted activities need to be assessed on a case by case basis taking into account the effects of the activity and values of the area for which it is proposed (More detail on the specific values of areas and the appropriateness of activities will be found in the park specific plans).

A consent or concession is required to carry out a restricted activity. The process for assessing restricted activities involves a number of steps outlined below. We aim to have a process that is fair and equitable, for both new and renewed applications, based on good information and predetermined criteria, and implemented in a manner consistent with the purpose and objectives of the plan.

Applicants will be required to provide a range of information including an outline of the proposed activity, its effects, and its compliance with relevant legislation, policies and plans.

In assessing the proposed activity we will look at the positive and negative effects of the activity over time in terms of a range of environmental and social factors. The objectives and policies in the other parts of the plan will also be considered. We may also need to consider more specific guidelines and policies such as the *Policy on Recreation and Tourism* for concession applications.

Some decisions on restricted activities may be made by Council staff, while others may require Council decisions, or in specific circumstances referral to the Minister of Conservation (for Scenic Reserves). Public comment may also be required.

Applications may be approved in full or with conditions, or declined.

Greater Wellington's *Policy for Recreation and Tourism* establishes a decision-making process and criteria for assessing applications for concessions (i.e. the right to undertake an activity in a park) and fees, charges and bonds relating to these. It deals with three major categories of concessions as follows.

#### Major concessions

Major concessions apply to high-impact activities that involve, for example, the building of structures, regular use or occupation of land, or activities that have impacts of regional significance. Examples of major concessions include golf courses and some major sporting events.

They require approval by Greater Wellington Regional Council or one of its committees. Where an activity is not provided for in a park-specific management plan, the public will be notified. Where an activity is already provided for in such a plan, public notification will be at Greater Wellington's discretion. A major concession may also require a resource consent. This is a separate procedure and not part of the concession application.

Major concessions are likely to have a term of over five years.

#### Minor concessions

Minor concessions are required for low-impact, small-scale or occasional operations such as some guiding services or tours. They require authorisation by a delegated officer of Greater Wellington, and are likely to be authorised as a licence or a permit with a term of up to five years.

# Temporary concessions

Temporary concessions apply to low-impact, single events within a six-month period, such as filming. They require authorisation by a delegated officer of Greater Wellington and are likely to be authorised as a permit.

### Removal of natural materials

This network management plan provides for limited removal of plants, animals and natural materials where this is ecologically sustainable. More detailed policy guidelines will be developed and the removal of natural materials will be managed by a permit system and in accordance with relevant legislation<sup>14</sup>.

#### **Prohibited activities**

Prohibited activities are not considered appropriate as they would have long-term adverse effects on the environment or would detract significantly from the enjoyment of other park users.

#### **Network utilities**

Network utilities and public works such as water, gas, electricity supply, and telecommunications have an important role in contributing to the health, safety and wellbeing of our region and nation. This role is recognised through various laws which establish the rights and responsibilities of the operators. While minor utilities, particularly those underground, have little impact on the environment or people, major utilities assets and operations may have significant effects. This plan aims to provide for public works and network utilities and comply with the relevant legislation whilst maintaining the essential values of regional parks and mitigating any adverse effects.

The plan provides for the operation and maintenance of existing network utilities by network utility operators<sup>15</sup> as an "allowed" activity. As the parks are places of public recreation, it is important that Greater Wellington is informed about planned works so that public health and safety issues can be managed. The safe operation of network utilities may also require the trimming or removal of vegetation in some circumstances. The plan provides for operators to trim or remove vegetation to allow for safe operation of utilities. In order to ensure that any effects on the environment are minimised, the plan requires operators to inform and consult with Greater Wellington when removing or trimming vegetation except in emergencies.

WGN\_DOCS#149348 PAGE 55 of 89

\_

Note that the removal of natural materials will be managed through a separate policy and process from the *Policy for Recreation and Tourism*.
 The meaning of "Network Utility Operator" in this plan is the same as that defined in the *Regional Policy Statement* for the Wellington Region (1995), Wellington Regional Council.

The erection of any new network utilities structures will be considered as "restricted" activities unless provided for in a park-specific plan. As the parks are primarily held for public recreation and for their natural and cultural values, our preference is for such structures to be located outside regional parks where this is possible. If it is necessary to locate network utilities within regional parks, then an assessment of their effects will be carried out in order to avoid, remedy or mitigate these.

For health and safety reasons, there are national standards regulating safe distances from network utilities for activities and developments. The plan seeks to ensure that these are complied with in all regional parks.

# Naming and commemorations

Each regional park has a unique history and character that has developed through a combination of natural and physical features, activities and use and community and cultural associations. These elements distinguish each park and make it special. It is important that the naming of parks and the features within them reflect their unique characteristics.

#### **Naming**

Based on public feedback, we propose that the names of regional parks or their features should reflect local history and heritage, relevant natural and physical features, and Maori names associated with the area.

As naming of parks and features can generate a great deal of public interest any decisions to name or rename them will be made by Greater Wellington following appropriate consultation with the community, Tangata Whenua and interest groups.

#### **Commemorations**

People often wish to commemorate events or associations with parks and Greater Wellington sometimes receives requests to place memorial or commemorative plaques, structures, or trees within regional parks. While it can be important to acknowledge associations with parks, this needs to occur in a way that is compatible with the purpose and nature of the park. It is important that structures and memorials do not proliferate and change the character of the parks.

While memorial structures have been erected in the past, it is not generally considered appropriate for regional parks. Every structure requires ongoing maintenance by Greater Wellington. In addition the personal and emotional ties to the memorials can sometimes lead to a sense of exclusiveness and an atmosphere that is not conducive to public use and enjoyment.

Any proposal for a physical structure as a memorial or commemoration will be considered as a discretionary activity in terms of Part B of this plan and will require approval by Greater Wellington.

In the past, memorial tree planting has occurred within regional parks. Tree planting provides an opportunity to acknowledge and recognise connections in a way that is more fitting with the parks' character and purpose. Greater Wellington will provide for commemorative tree planting in some areas within the regional park network (though not necessarily in all parks). This may be in designated areas or as part of a broader planting programme determined by Greater Wellington upon application.

Park specific plans will provide more detail on whether and where designated areas may be provided and the types of commemorations allowed.

It is not appropriate for ashes to be buried or spread, or for body parts to be buried, within regional parks. These matters are dealt with by territorial local authorities and subject to regulation.

WGN\_DOCS#149348 PAGE 57 of 89

# **Objectives**

- K. Parks provide for a range of sustainable uses, including recreational, community, Tangata Whenua customary and commercial uses.
- L. A range of visitor and outdoor recreation opportunities is made available across the regional parks network that complements and enhances the opportunities available on other public lands in the region.
- M. Names of regional parks and the features within them reflect their natural and physical features, heritage values, and historical, cultural and community associations.

### **Policies**

# Sustainable management

- 39. When considering applications for new or renewed activities and uses in park to:
  - provide for activities and uses that are sustainable and contribute to a sustainable region
  - discourage or prohibit activities and uses that are unsustainable or detract from a sustainable region.
- 40. To monitor the use and development of the parks and the resulting effects.
- 41. To support the use of regional parks as places that encourage increased learning about the environment, cultural heritage and best practice for sustainable management of the environment.

#### Range of opportunities

- 42. To maintain a network of parks that provides for a wide range of opportunities. Not all opportunities will be available in all parks.
- 43. To maintain a network of tracks that provides access through the parks and a range of opportunities.
- 44. To offer varied opportunities for park users by providing multiple use tracks and facilities where possible and appropriate.
- 45. To separate or prohibit uses where it is necessary to protect health and safety and environmental or heritage values, or to prevent conflicts between different activities.
- 46. When developing new tracks, to give priority to:
  - developing links to other important recreational areas
  - developing circuits and loop tracks
  - protecting environmental and heritage features.

- 47. To promote accessibility, recreation opportunities and use of facilities for people of all cultures, ages, fitness levels and physical abilities.
- 48. To provide for educational and recreational programmes within the parks.

# *Use and development*

- 49. To provide for activities and uses that are appropriate to an area's character and management objectives.
- 50. To identify key development nodes in each park-specific management plan and concentrate intensive use and development at these nodes.
- 51. To provide facilities and services necessary to enhance visitor experiences and that contribute to environmental protection, maintaining recreational opportunities, interpretation and information, managing conflicting demands, and public health and safety.
- 52. To require park visitors and concessionaires to remove any rubbish they bring to, or generate in, the park (except at designated campgrounds, where limited rubbish facilities will be provided).

#### Access

- 53. To allow free public access to the parks subject to necessary restrictions relating to current and future:
  - protection of environmental, heritage and Tangata Whenua values
  - maintenance of public health and safety
  - management purposes<sup>16</sup>
  - approved special events, leases, licences and concessions.
- 54. To minimise the impact of any necessary restrictions on public access.
- 55. To grant exclusive use of park resources only to the extent necessary to enable the carrying out of a commercial or recreational activity which could not otherwise proceed and which, in the opinion of Greater Wellington, is an activity which should be permitted in terms of the policies and objectives of this plan, and then under such conditions as Greater Wellington may impose.
- 56. To facilitate access to regional parks by providing an adequate number and geographical spread of park entrances.

WGN\_DOCS#149348 PAGE 59 of 89

-

<sup>&</sup>lt;sup>16</sup> Including park maintenance and farming purposes.

# **Farming**

- 57. To allow pastoral farming where it:
  - contributes to the public use, enjoyment and educational potential of regional parks by augmenting the range of recreational and landscape settings available to visitors
  - is consistent with the objectives for the protection and management of the natural and cultural resources of the parks
  - does not adversely affect significant natural or cultural values
  - is in accordance with, and models, good land management practices and animal husbandry
  - complies with all relevant statutory requirements.

# Removal of natural materials

- 58. To provide for the use and removal of natural materials (plants, animals, soil, rocks etc)<sup>17</sup> from regional parks for management purposes subject to Policy 25.
- 59. To provide for the removal or trimming of vegetation by network utilities companies to ensure safe operation of network utilities, subject to consultation with Greater Wellington.
- 60. To manage the use and removal of natural materials by the public, (other than provided for in Policy 21), from the parks by a permit system. Permits will be granted or declined on the basis of the policies 23and 24 below
- 61. To permit the removal of natural materials by the public under the following circumstances, as may be agreed upon by Greater Wellington, and subject to any conditions imposed:
  - by Tangata Whenua for customary purposes
  - by members of the community for:
    - scientific or research purposes
    - cultural or social purposes
    - conservation and ecological restoration projects.
- 62. To consider applications for the use or removal of natural materials for commercial purposes where a public good benefit can be demonstrated and subject to policy 25 and any conditions imposed.

-

<sup>&</sup>lt;sup>17</sup> Greater Wellington does not have a role in regulating fishing within the regional parks (i.e. the removal of fish species from the parks). Fishing is regulated variously by DoC, the Ministry of Fisheries and the Fish and Game Council. Similarly the Department of Conservation is required to give permission for activities affecting wildlife under the Wildlife Act 1953.

- 63. To consider, when assessing applications to remove materials from the park:
  - the legal status of the land and species concerned
  - the ecological effects of the activity including effects on the population, habitat and functioning of the ecosystem over time
  - the availability of alternative opportunities
  - any other potential effects of the activity on park values and the factors outlined in Table 3.

#### Recreational hunting

- 64. To provide for recreational hunting, subject to the management of ecological values, and provided it does not take priority over other pest animal management techniques.
- 65. To control recreational hunting through a permit system to ensure the safety of hunters and members of the public.

#### Research

- 66. To require permission for research in the parks where it:
  - requires information or access beyond that provided to the general public; and/or
  - is intrusive or disturbs heritage features and would require Historic Places
    Trust consent
  - may cause disturbance of, or require removal of, plants, animals or natural materials.
- 67. A copy of all research undertaken in the parks must be provided to Greater Wellington.

#### Natural hazards

- 68. To avoid siting or retaining permanent facilities and structures in natural hazard zones associated with flooding, land instability and dune systems.
- 69. To use practices that minimise erosion when carrying out works or activities.
- 70. Where erosion exists, to use appropriate mechanisms and practices to mitigate it that are in sympathy with the area's ecological and landscape values.
- 71. To prohibit the public use of open fires in all parks without a permit from the relevant Rural Fire Authority.
- 72. To allow the use of portable gas barbecues and camping stoves in the parks at designated sites with appropriate controls.
- 73. To use open fires only for operational purposes where the necessary fire permits have been obtained from the relevant authority.

WGN\_DOCS#149348 PAGE 61 of 89

# Use and occupation

74. Activities and uses that are allowed, managed, restricted or prohibited under this plan are outlines as follows:

Category	Activity/Use	
Category Allowed	Activity/Use  General activities The following activities may be undertaken by individuals or groups for non-commercial purposes subject to restrictions outlined below:  • walking, running and tramping  • swimming  • barbecues at designated sites  • filming or photography for personal, family and non-commercial purposes  • informal individual family or group activities including sports and games.  In order to protect the park environment and the health, safety and wellbeing of other users and to facilitate park operations, restrictions may be placed on the activities identified above relating to:  • size of group  • location  • duration  • time of day	
	<ul> <li>season or time of year</li> <li>infrastructure conditions</li> <li>environmental conditions.</li> </ul> Dogs, horse riding and mountain biking	
	Dogs, horse riding and mountain biking will generally be allowed where they do not adversely affect other users or park values and subject to the following limitations:	
	<ul> <li>Dogs will generally be allowed in all areas except for:</li> <li>specified areas of high ecological values</li> <li>campsites</li> <li>designated farming areas</li> <li>any areas restricted to protect the park environment and the health and safety of park users and to facilitate park operations</li> </ul>	
	Dogs must be under control at all times and/or leashed in designated areas and owners must remove all droppings from the park.	
	Mountain biking and horse riding will generally be allowed on tracks, except where it is specifically prohibited. Restrictions may be implemented as necessary to protect the park environment and the health and safety of park users and to facilitate park operations.	
	Network Utilities	
	The operation and maintenance of existing network utilities within regional parks will be provided for.	
Managed	Permission or a permit will be required for the following activities undertaken for non-commercial purposes which require temporary exclusive use of an area so as to avoid over-allocation of resources and conflict between users: <ul> <li>camping</li> <li>picnic areas or space reservations for groups</li> <li>use of the Ken Gray Educational Centre or Stratton Street Woolshed</li> </ul>	
	<ul> <li>recreational hunting in designated areas.</li> </ul>	

Category	Activity/Use	
Restricted	Any activity that is not "allowed", "managed" or "prohibited" under this plan is a restricted activity at consent or concession is required to undertake the activity. Restricted activities will be assessed of case by case basis. Restricted activities may include, but are not limited to, the following activities:  • the use or removal of natural materials from parks  • conducting research	
	<ul> <li>commercial activities (other than network utility operations provided for as "allowed" activities)</li> <li>filming (e.g. documentary, movie, commercial or photo shoot)</li> <li>quided activities</li> </ul>	
	conducting events (e.g. triathlon, horse trial events etc)	
	<ul> <li>conducting one-off activities involving site occupation or use (e.g. a festival or concert, a large group picnic, selling food or drinks)</li> </ul>	
	<ul> <li>building structures</li> <li>use of an existing building (other than the Ken Gray Educational Centre or Stratton Street Woolshed)</li> </ul>	
	<ul> <li>offering transport services</li> <li>offering hire services</li> <li>motorised recreation.</li> </ul>	
	<ul> <li>Leases and licences</li> <li>Leases and licences may be granted for the use of areas or sites within the parks where the use:</li> <li>provides services or benefits to park users; and</li> <li>is consistent with the objectives and policies of this plan and the relevant park management plan.</li> </ul>	
	Exclusive use of park resources will generally be granted only to the extent necessary to enable the carrying out of a commercial or recreational activity which could not otherwise proceed, and which, in the opinion of Greater Wellington, is an activity which should be permitted in terms of the policies and objectives of this plan, and then under such conditions as Greater Wellington may impose.	
Prohibited	The spreading or burial of ashes or body parts.	
	Any activity that is prohibited through a park-specific management plan in a particular park, or area of a park or parks.	

#### Assessing effects of activities and uses

- 75. To consider applications for new or renewed restricted activities and uses on a case by case basis.
- 76. To process applications for new or renewed restricted activities and uses in an efficient, consistent and transparent manner.
- 77. To require applicants to provide the following information commensurate with the proposed activity and its effects:
  - a description of the proposed activity including the preferred location, number of people and duration/frequency of the activity
  - a description of the potential effects of the activity on park values and the factors outlined in Table 3
  - a description of any measures proposed for mitigating potential adverse effects
  - an assessment demonstrating that no other suitable location outside the proposed regional park is available
  - a statement of any approvals required from other agencies
  - an identification of any persons affected, consultation undertaken, and the responses of those consulted; and
  - an assessment that demonstrates the proposed activity is consistent with the management plan and relevant legislation.

WGN\_DOCS#149348 PAGE 63 of 89

- 78. To undertake appropriate consultation with Tangata Whenua, the community and affected parties when assessing proposed activities and uses commensurate with the potential effects.
- 79. To publicly notify applications where the:
  - application is for a major concession which has not been contemplated in the park specific management plan
  - Council determines that it is in the public interest.
- 80. To assess the positive and negative effects of these proposed activities and uses over time, in terms of the factors outlined in Table 3
- 81. To determine whether permission for a proposed activity or use will be granted (and if there are any necessary conditions) based on this assessment of effects and the responses to any consultation undertaken by the applicant and Greater Wellington.
- 82. Decisions on restricted activities will be made at the appropriate level of Council taking into account the nature and scale of the proposed activity and its potential effects.
- 83. Applications may be approved in full or with conditions, or declined.
- 84. When approving restricted activities, Greater Wellington may charge a fee or require a bond to be posted or require mitigation or compensation.

#### Network utilities

- 85. To recognise and provide for the operation and maintenance of existing network utilities within regional parks as allowed activities.
- 86. To comply with relevant legislation relating to the operation and maintenance of network utilities.
- 87. To provide for network utility operators to remove or trim vegetation, subject to consultation with Greater Wellington (except in cases of emergency).
- 88. To consider applications for the development of new network utilities within regional parks as restricted activities unless specifically provided for in a park specific plan.
- 89. To ensure that national standards regulating safe distances from network utilities for activities and developments are complied with in all regional parks.

Table 3: Factors to take into account when assessing activities

Environmental	ntal • biodiversity	
	water	
	• air	
	• energy	
	• land	
	waste	
Social	landscape  Targets Milesons	
Social	Tangata Whenua	
	cultural heritage	
	recreational opportunities	
	• other users	
	• community	
	park neighbours	
	access/Transport	
	safety/Hazards (including to other users)	
	education	
	amenity values	
	exclusivity of use	
	<ul> <li>amount of land required/duration of activity/frequency of activity/number of people involved</li> </ul>	
Park management	consistency with legislation	
_	consistency with park plan (including the values and potential values of the area)	
	consistency with relevant policies	
	other consent/approval required	
	experience/Capability of applicant	
	compliance with bylaws	
	alternative locations	
Economic	costs and benefits to Greater Wellington and the region	
	viability of the enterprise	

#### Naming and commemorations

- 90. When naming parks or park features, to give preference to names that reflect the natural and physical features, local history and heritage, and cultural and community associations.
- 91. The naming or renaming of parks or significant park features will require the approval of Council following appropriate consultation with the public, Tangata Whenua and interest groups.
- 92. To promote awareness of, and respect for, Maori language and place names within regional parks.
- 93. To provide opportunities for memorials and commemorative tree planting in designated areas as determined by Greater Wellington where the activity is consistent with the management plan and focus for the area.
- 94. To consider applications for memorial and commemorative structures as discretionary activities.
- 95. To prohibit the spreading or burial of ashes and the burial of body parts within regional parks.

WGN\_DOCS#149348 PAGE 65 of 89

# Part C – Partnerships in parks



Community planting, Arbor Day, 1999, Kaitoke Regional Park (GREATER WELLINGTON REGIONAL COUNCIL)

WGN\_DOCS#149348 PAGE 67 of 89

# **Involving community partners**

Parks: community assets

Regional parks are valuable assets managed by Greater Wellington on behalf of the regional community. It is important that park management is responsive to the needs and interests of our regional community, whilst providing for those of future generations and protecting the essential values of the parks. We need to work together with the community to make this happen.

Our regional community is broad and diverse with wide-ranging interests in regional parks. Everyone in the region has a stake in the parks as ratepayers or residents and their views are important whether they use the parks or not. Groups with particular interests in the parks include park users, local communities and neighbours, landowners, statutory agencies, volunteers, community groups, and interest groups.

# The importance of relationships

We need to build and maintain a range of relationships if park management is to be responsive to community needs, values and interests. These relationships occur at many levels and operate in different ways depending upon the issues and people involved. However, there are common principles that apply to them all. We aim to build and maintain relationships with the community based on good faith, co-operation and understanding by:

- sharing information and knowledge
- consulting where appropriate
- supporting the community's informed contribution to the decision making process
- encouraging community participation and working with community partners
- liaising with landowners, neighbours, local communities and other statutory agencies.

# **Sharing information and knowledge**

We need to gather and communicate information about the parks effectively if we are to engage the great diversity of people interested in the parks. The community holds a lot of knowledge that can enhance park management and help us achieve our vision. Formal surveys and studies through to 'on the ground' discussions with neighbours and park users are all means of getting to know our communities better. Similarly, it is important that information about the parks is shared with the community in a relevant and timely manner.

#### Consultation

Greater Wellington has overall responsibility for park management and policy making in relation to the parks. However, effective park management requires good relationships with a range of individuals, agencies and groups. Appropriate consultation with the community is vital to ensure that we make the right choices for the parks. While Greater Wellington has statutory obligations to consult with the public during the development of management plans, we see consultation as extending beyond this. We will continue to facilitate community involvement in parks and work with groups with knowledge, skills, and ideas to contribute. We will also consult with the public when considering any major developments that haven't been specifically considered in management plans.

# **Encouraging community participation and working with community partners**

Greater Wellington works with a range of community partners in areas as diverse as ecological restoration projects to policy development. We will continue to support opportunities for groups to work with us in partnership to achieve the objectives and policies of this plan, recognising that the ways that this occur will differ depending on the circumstances of each situation. For example, we will facilitate the development of "Friends" groups as an umbrella interest group for each park where there is clear community support for this.

Community partnerships offer benefits for all parties including:

- greater understanding between park managers and the community about values and needs
- establishment of communication and trust
- exchange of knowledge and skills between Greater Wellington and the community
- greater community support for the parks, their values and their protection
- more eyes and ears on the ground, providing informal monitoring and reducing the need for enforcement and control
- additional help to get things done that might not otherwise be achieved.

There are currently hundreds of volunteers who enhance our parks through a range of activities – from bird monitoring to raising and planting native seedlings, helping with restoration projects and participating in policy development. These include groups of local residents, local environmental associations, park user groups, "friends" of the parks groups, individuals and many more. It is likely that volunteers will have a greater role in the future – for example in guiding and interpretation. We want to provide a volunteer programme that:

- is effective, satisfying and has benefits for volunteers, Greater Wellington and the parks
- provides for different levels and types of involvement to encourage wider community involvement
- has a long-term focus to contribute to the long-term vision and goals for park management
- is planned and undertaken in collaboration with the community
- ensures that both Greater Wellington and volunteers have the necessary resources and skills to make their contribution.

#### Liaising with landowners, neighbours, local communities and agencies

Co-operation with landowners, neighbours and local communities is vital for the effective management of the parks. There is a flow of social, economic and ecological effects between the parks and surrounding community. Plants, animals, fire, air and water do not recognise park boundaries and we can't manage parks in isolation from their surrounding environment. For example, problems of weed invasion, water pollution and impacts of domestic animals need to be addressed in co-operation with neighbours. We need to ensure that activities within the parks do not adversely affect our neighbours and vice versa. It is also important to consult and work with park landowners when developing management plans and policy and in on going park management.

We work closely with a range of other agencies that have complementary roles in land, recreation and environmental management. In particular, DoC manages large amounts of land for conservation and recreation and local authorities are responsible for a range of reserves and controlling land use. We will continue to work collaboratively with these agencies to ensure that the needs and values of the region are provided for.

WGN\_DOCS#149348 PAGE 69 of 89

# **Objectives**

- N. Parks reflect the needs and values of the regional community.
- O. Consistent with Greater Wellington's management role, regional parks are used and valued by the community who are actively involved with them.
- P. Community understanding of, and support for, parks is increased through involvement in parks.

#### **Policies**

- 96. To promote the parks and provide accessible, relevant information to the community about park management and values.
- 97. To share information with the community to enhance park management.
- 98. To build and maintain relationships and consult with the community in accordance with the provisions of the Local Government Act 2002.
- 99. To encourage and support community involvement in regional parks using mechanisms appropriate to each circumstance and recognising that policy decisions remain with Greater Wellington.
- 100. To provide an effective volunteer programme which fulfils the needs of both the parks and the volunteers.
- 101. To consult and work with park landowners in the development of park management plans and ongoing park management.
- 102. To be a good neighbour and work with neighbours to ensure that issues of interest and concern are addressed in park management.
- 103. To co-operate with local and central government, other agencies and the community to protect the values of the regional parks and maximise the benefits from them.

# **Working together with Tangata Whenua**

# Ongoing relationships

Tangata Whenua have ongoing relationships with and interests in the lands on which the regional parks are established, and seek to continue traditional practices for protecting natural and cultural heritage resources. Greater Wellington will work with Tangata Whenua to recognise and, where appropriate, provide for these in park management.

# The Charter of Understanding

The Charter of Understanding establishes the relationships between Tangata Whenua and Greater Wellington and guides our relationships in all areas of Council business. The Charter recognises the right of Greater Wellington to govern and carry out its statutory functions, and the rangatiratanga of the Tangata Whenua. The relationship is intended to be mutually beneficial and based on good faith, co-operation and understanding.

#### Tangata Whenua Interests

Tangata Whenua have said that they want to be involved in the parks through:

- The expression of kaitiakitanga (the traditional guardianship role of Tangata Whenua) in the parks.
- Customary care and use of natural resources such as mahinga kai (food gathering areas) or plants for weaving or medicinal purposes.
- Participation in the management of their cultural heritage and wahi tapu.
- Informing and educating the public about their history, tikanga and interests in the parks.
- Reflection of Tangata Whenua status throughout the parks, e.g. in signage.
- Employment opportunities for Iwi members.
- Providing opportunities and activities of interest and relevance to Maori in the parks.

The objectives and policies that follow set out the ways in which Greater Wellington proposes to work with Tangata Whenua to provide for these interests.

#### Treaty claims

Tangata Whenua have also highlighted the importance of their Treaty claims. There are a number of claims registered with the Waitangi Tribunal that cover the regional parks. Claims over central Wellington (the Port Nicholson Block) have been heard by the Tribunal and a report is due out soon. It is likely that the claimants and the Crown will then negotiate a settlement. Many other claims are potentially years away from a Tribunal hearing and resolution.

Whilst Crown land may be available for settlement of Treaty claims, land owned by Greater Wellington is considered to be private land and is not available for use in Treaty settlements. The current Government policy in terms of Treaty settlements is that Council-administered reserves comprising Crown land will not be included in Treaty settlement packages without the express consent of Greater Wellington concerned (see Table 1 in Section 1 for an outline of the tenure of the parks).

WGN\_DOCS#149348 PAGE 71 of 89

In managing the parks, Greater Wellington will stay informed of the status of Treaty claims and settlements and try to ensure that its actions do not compromise the ability of the Crown and Tangata Whenua to settle these longstanding grievances. For example, it will be important for Greater Wellington to consult with Tangata Whenua over any potential acquisitions of land, any changes of ownership to current park lands, or any major developments within the parks.

# Working together

We need to work together to determine arrangements that address Greater Wellington's wider public interest responsibilities alongside those of Tangata Whenua. The specific mechanisms for this will vary depending on the nature of each party's interests and the circumstances of the case. The management objectives and policies outlined below provide a starting point. We will work towards developing relationships, and appropriate arrangements, with Tangata Whenua at a range of levels that work for both parties and the parks.

The relationship between Greater Wellington and Tangata Whenua is important in different aspects of park management. The objectives and policies outlined in this section are relevant to, and should be read in conjunction with, the remainder of the plan.



Mereiwa Broughton, Wellington Tenths Trust,
Margaret Shields, Chairperson, Greater Wellington, and Councillor Chris Laidlaw.
Attending planting on the day of the Rimutaka Rail Trail Registration as an historic area 2002
(GREATER WELLINGTON REGIONAL COUNCIL)

# **Objectives**

- Q. Regional parks are managed in co-operation with Tangata Whenua.
- R. The traditional guardianship role of Tangata Whenua is recognised and provided for.
- S. Tangata Whenua interests in respect of their lands, forests, fisheries and other taonga are actively protected.

# **Policies**

Consistent with Greater Wellington's management role and reasonable public use and enjoyment, to work with Tangata Whenua to:

- 104. Develop and maintain relationships based on good faith, co-operation and understanding.
- 105. Consult with Tangata Whenua in accordance with the provisions of the Local Government Act 2002.
- 106. Determine opportunities for the practical expression of traditional guardianship roles of Tangata Whenua and the maintenance of mauri<sup>18</sup>.
- 107. Recognise and provide for the customary use of natural resources by Tangata Whenua within the context of sustainable management and in accordance with relevant legislation.
- 108. Recognise Tangata Whenua knowledge in defining the cultural importance of areas, the information provided to the public, and the interpretation of Tangata Whenua histories.
- 109. Provide appropriate opportunities for Tangata Whenua participation in the management and protection of wahi tapu.
- 110. Promote awareness of, and respect for, Tangata Whenua culture, interests, heritage, language and place names within the parks.
- 111. Take account of relevant Treaty of Waitangi claims when developing policies and plans and making management decisions, and acquiring or disposing of lands.
- 112. Identify and, where appropriate, make provision for the specific recreational needs of Tangata Whenua.

WGN\_DOCS#149348 PAGE 73 of 89

\_

<sup>&</sup>lt;sup>18</sup> Defined in the *Regional Policy Statement* as the "Life principles present in all things".

# **Section 3 – Monitoring and review**



View of Kapiti Island from Queen Elizabeth Park (GREATER WELLINGTON REGIONAL COUNCIL)

WGN\_DOCS#149348 PAGE 75 of 89

# Monitoring and review

Both the Local Government Act 1974 and the Reserves Act 1977 require that park management plans adapt to changing circumstances or increased knowledge (\$41(4)) Reserves Act, s619I Local Government Act). The Local Government Act requires that management plans be reviewed every five years, while the Reserves Act requires continuous review with a minimum review period of ten years.

To meet these requirements, Greater Wellington will:

- undertake continuous monitoring of the Regional Parks Network Management Plan and park specific management plans
- assess the suitability and effectiveness of these plans for responding to park management issues
- review the plans (or parts thereof) if monitoring shows that circumstances and/or knowledge has changed so as to require a review
- review the plans every five years.

This part of the plan identifies what will be monitored and how, and the circumstances in which reviews (or partial reviews) will be undertaken.

#### Plan review

This plan will be reviewed every five years. In the interim Greater Wellington may decide to review part of, or the entire plan, in response to:

- results from monitoring that indicate the need for a change or review
- the identification of new management issues, problems or activities that are not addressed in the plan but for which policy is required
- changes in national policy including new or amended laws, regulations or other actions which may render the plan inoperable or illegal
- policy changes made by Greater Wellington that affect the way parks are managed
- new parks purchased or land placed under the control of Greater Wellington.

Where reviews are undertaken, the processes set out Section 41 of the Reserves Act 1977 and Section 619I will be followed as applicable. These sections are set out in Appendix 1 and involve public consultation.

# **Monitoring**

Greater Wellington will monitor the park environment and the effect of land use and developments as necessary to assess the appropriateness and effectiveness of this plan. Monitoring programmes will be identified and implemented through Greater Wellington's annual planning process. Monitoring techniques used may change over time in response to changing circumstances and developments in monitoring tools.

What will be monitored?	Hour	
wnat wiii be monitored?	How?	
Environmental values	(NOTE THE TECHNIQUES USED MAY CHANGE OVER TIME)  • Exclosure/permanent forest plots	
Health of ecosystems	Seedling plots	
<ul> <li>Viability of populations of threatened</li> </ul>	Bird transects	
species	Photographic monitoring	
<ul> <li>Changes in plant pest, invasive plant and</li> </ul>	Fruitfall plots	
animal pest populations over time	Fruitian plots     Fruiting and flowering surveys	
Achievement of Environmental Asset	Rare plant monitoring	
Management Program	Wetland/dune monitoring	
Environmental enhancement	Plant pest, invasive plant and animal pest surveys	
Achievement of Environmental	Introduced insect and pathogen surveys	
Management Strategy	Surveys of ecosystems and habitats	
	Monitoring achievement of Environmental	
	Management Strategy targets	
Landscape	Photographic surveys, photo point monitoring	
Changes in landscape quality over time –	Visitor satisfaction surveys	
open space, key sight lines, vistas and		
views over time		
Effects of park activities on significant		
geological features  Cultural heritage	Photographia surveys photograph monitorin	
Condition of cultural heritage resources	Photographic surveys, photo point monitoring	
Condition of cultural heritage resources     Threats to cultural heritage resources	<ul><li> Visitor satisfaction surveys</li><li> Conservation Plans, condition monitoring</li></ul>	
Timeats to cultural heritage resources	HPT permits	
Use	Visitor surveys	
Park user satisfaction	Visitor satisfaction surveys (biennial)	
Diversity of recreation opportunities	Public surveys	
available within parks	Focus groups	
Cumulative impact of development on park	Benchmarking exercises (against similar areas and	
setting and character	settings)	
Popularity of recreational activities	Review of bookings for reservable sites and	
	campsites	
	Permit numbers - camping /hunting/ events/filming	
	etc.)	
Community values and partnerships	<ul><li>Concession numbers and type.</li><li>Visitor surveys</li></ul>	
Community and park user expectations and	<ul><li>Visitor surveys</li><li>Visitor satisfaction surveys (biennial)</li></ul>	
preferences with respect to use and	Public surveys	
protection protection	Regional Outdoors surveys	
Community and park user awareness and	Education programmes – number of participants	
understanding of park resources and values	Number of volunteer groups and days	
Level of community involvement in parks		
Success of community partnerships in		
furthering Plan objectives and policies		
Responsiveness of park neighbours to plan  Accept management	Audie of ulusiant	
<ul><li>Asset management</li><li>Achievement of Asset Management</li></ul>	Audit of physical assets     Panchmarking avarages (against similar areas and	
Programme Programme	Benchmarking exercises (against similar areas and settings)	
1 Togramme	Meeting service/maintenance standards	
	Achieving renewals/ replacements Capex	
	programmes	
	Condition monitoring	
	Compliance with legislation – consents, public	
	safety etc.	

WGN\_DOCS#149348 PAGE 77 of 89

# **Appendix 1 – Relevant legislation**

#### **Local Government Act 2002**

- 138. Restrictions on disposal of parks—
- (1) In this subpart, "park"—
  - (a) means land acquired or used principally for community, recreational, environmental, cultural, or spiritual purposes; but
  - (b) does not include land that is held as a reserve, or part of a reserve, under the Reserves Act 1977.
- (2) A local authority proposing to sell or otherwise dispose of a park or part of it must consult on the proposal before it sells or agrees to sell the park or part of it.
- 139. Protection of regional parks or reserves—
- (1) For the purpose of enabling a regional council to protect a regional park or regional reserve or part of a regional park or regional reserve, the Governor-General may, by Order in Council made on the application of a regional council and on the recommendation of the Minister, declare a regional park or regional reserve or part of a regional park or regional reserve in its region to be protected in perpetuity from sale or other disposition by the regional council.
- (2) An Order in Council made under this section must specify the regional park or regional reserve or part of a regional park or regional reserve to which the order applies—
  - (a) by name and legal description; or
  - (b) by name and description of the location of the land.
- (3) However, if retention of the land would not materially enhance the conservation or recreational values of the regional park or regional reserve, an Order in Council made under this section does not prevent the regional council from selling or disposing of part of a regional park or regional reserve—
  - (a) to make a minor boundary adjustment to the park or reserve:
  - (b) for the purpose of the more efficient administration of the regional park or regional reserve.
- (4) This section does not apply to a regional reserve that is a reserve held and administered under the Reserves Act 1977.
- 270. Repeal of provisions relating to regional parks of Wellington Regional Council—Sections 619 and 619C to 619I of the Local Government Act 1974 (which relate to the regional parks and reserves of the Wellington Regional Council) are repealed as from the close of the period of 60 months beginning with the date of commencement of this section.

#### **Local Government Act 1974**

- 619. Powers of Auckland and Wellington Regional Councils in relation to regional parks and reserves—
- (1) In this section, unless the context otherwise requires, "council" means the Auckland Regional Council or the Wellington Regional Council.
- (2) If a council is of the opinion that any piece of land (which is within, or reasonably close to, its region and which is not vested in any public body) should, in the interests of the region and by reason of—
  - (a) Its particular features, being—
    - (i) Natural features, landscape, native bush, or vegetation; or
    - (ii)Historic, scenic, archaeological, biological, educational, community, or cultural features or other special features or values; or
  - (b) Its recreational significance or potential; or
  - (c) Both—

be held in perpetuity for the purpose of protecting and preserving its intrinsic worth or for the benefit, enjoyment, and use of the public (and, in particular, the public of the region), Greater Wellington may purchase or otherwise acquire the piece of land or take the piece of land for a public work under the Public Works Act 1981 as a regional park or regional reserve.

- (3) No council may, under subsection (1) of this section, take land outside its region, unless the territorial authority within whose district the land is situated consents to the taking.
- (4) Any land which is vested in a public body may, if a council and the public body controlling the land so agree, be transferred to Greater Wellington upon such terms as may be agreed upon between Greater Wellington and the public body, or, in default of agreement, on such terms as may be determined by the Commission on the application of either party. Any land so transferred shall be held by Greater Wellington subject to the trusts (if any) affecting the land at the time of the transfer, and Greater Wellington shall have and may exercise all the powers and authorities in respect of the land that were possessed by the public body from which the land was transferred.
- (5) A council may set aside as a regional park or part thereof any land vested in it, and shall, in respect of any land so set aside, and in respect of any regional park or part thereof or any other land owned or occupied by Greater Wellington for any other purpose, other than a public reserve subject to the Reserves Act 1977, have in addition to, and not in substitution for, any other powers possessed by a council in respect of the park or other land the power to establish and maintain botanical gardens and all the powers vested in territorial authorities by section 601 of this Act.
- (6) A council may, on any regional park owned, administered, or controlled by it, provide buildings suitable for the purposes of conducting therein a shop or kiosk at which members of the public using such regional park may purchase such articles or commodities which they may reasonably require; and Greater Wellington may grant a lease or licence of the same to any person or persons, whether incorporated or not, at such rental or other consideration and for such period (with or without any right of renewal) and upon such terms and conditions as it thinks fit.

WGN\_DOCS#149348 PAGE 79 of 89

- (7) In addition to any other powers vested in it a council may from time to time in its discretion, and upon and subject to such terms and conditions as it thinks fit, make monetary grants to a local authority in or towards payment of the cost of providing, improving, or maintaining public access, whether by the road or otherwise, to a regional park or part thereof.
- (8) Any territorial authority whose district is partly or wholly within the region of Greater Wellington may contribute such amounts as it thinks fit towards the establishment, maintenance, development, or extension of regional parks or regional reserves or both.
- (9) Any amount contributed under subsection (8) of this section by a territorial authority shall be in addition to any amount contributed from the district of that territorial authority by way of rates towards the establishment, maintenance, development, or extension of regional parks or regional reserves or both.

# 619 C. Wellington regional parks

The Wellington Regional Council shall continue to have responsibility for the following regional parks:

Battle Hill Farm Forest Park Belmont Regional Park East Harbour Regional Park Kaitoke Regional Park Oueen Elizabeth Park

# 619D. Management plans for regional parks

As soon as practicable after the commencement of this section, the Auckland Regional Council and the Wellington Regional Council—

- (a) Shall each prepare and approve, and thereafter maintain, in accordance with this Act, a management plan for each regional park vested in it; and
- (b) In the exercise of its functions in relation to a regional park, shall comply with the approved management plan for that regional park.

# 619E. Contents of management plans

Except in the case of Regional Botanic Gardens, each management plan prepared under section 619D of this Act—

- (a) Shall provide for and ensure that the public is allowed the use, enjoyment, and benefit of the park to which it relates, and of any foreshore or water area adjoining it which is not used for water supply purposes, in a manner and to an extent that is consistent with the conservation and protection of the intrinsic worth of the park; and
- (b) To that end, but without limitation, may provide, as appropriate,—
  - (i) For resource protection and management strategies; and
  - (ii) For the construction of roadways, paths, tracks, and lookouts; and
  - (iii) For parts of the regional park to be used for picnic grounds, parking places for vehicles and boats, camping grounds, launching and mooring places for boats, or for buildings and other facilities and amenities necessary for the public using the regional park or for the interpretation of the regional park to the public; and
  - (iv) For the planting of flora, whether indigenous or exotic, appropriate to the regional park and its functions or for soil conservation purposes; and
  - (v) For open parts of the regional park to be enclosed, laid down or renewed in grass and to be grazed; and
  - (vi) For public access to part or parts of the regional park to be restricted or prohibited.

# 619F. Public notice of preparation of first management plan

- (1) Before preparing under section 619D of this Act in respect of any regional park the first management plan for that regional park, the regional council shall—
  - (a) Give public notice of its intention to do so; and
  - (b) In that notice, invite persons and organisations interested to send to it at its office, within a time, or not later than a date, specified in the notice, written comments or suggestions on the proposed plan.
- (2) In preparing the plan, the regional council shall give full consideration to any comments or suggestions received in response to the invitation contained in the public notice.

# 619G. Public notice of draft management plan

- (1) Every management plan prepared under section 619D of this Act shall be prepared first in draft form.
- (2) When any management plan has been prepared in draft form, the regional council shall—
  - (a) Give public notice
    - (i) Stating that the draft management plan is open for inspection at a place and at times specified in the notice; and
    - (ii) Calling upon persons and organisations interested to lodge with the regional council submissions on the contents of the draft plan by a specified date, being not less than 2 months after the first date of publication of the notice; and
  - (b) To the extent that it is practicable, send a copy of that public notice to all persons and organisations who or which had, pursuant to section 619F(1)(b) of this Act, sent written comments or suggestions to the regional council; and
  - (c) Make the draft plan available at its office for public inspection, free of charge, during ordinary office hours.

# 619H. Obligation to consider submissions and make amendments—

The regional council—

- (a) Shall, after the date specified pursuant to section 619(2)(a)(ii) of this Act, give full consideration to any submissions received in relation to the draft management plan, and, to that end, shall give every person and organisation who or which lodged a submission the opportunity of appearing before the regional council or committee or a subcommittee thereof in support of the submission; and
- (b) Shall thereafter make such amendments to the draft management plan as it considers appropriate before approving the plan.

WGN\_DOCS#149348 PAGE 81 of 89

# 619I. Review and change of management plans—

- (1) A regional council that is, under section 619Dof this Act, maintaining a management plan for a regional park may at any time undertake a comprehensive review of that management plan.
- (2) The purpose of the review shall be to ensure that the management plan is adapted to changing circumstances or is in accordance with increased knowledge.
- (3) Where 5 years have elapsed since any such management plan was first approved, the regional council shall undertake under this section a comprehensive review of that management plan.
- (4) In conducting a comprehensive review under this section, the regional council shall follow the procedure specified in sections 619F to 619H of this Act.
- (5) If at any time the regional council considers that a change to an approved management plan is justified, it may make a change to that approved management plan by following the procedure specified in sections 619F to 619H of this Act.

#### **Reserves Act 1977**

#### 17. Recreation reserves---

- (1) It is hereby declared that the appropriate provisions of this Act shall have effect, in relation to reserves classified as recreation reserves, for the purpose of providing areas for the recreation and sporting activities and the physical welfare and enjoyment of the public, and for the protection of the natural environment and beauty of the countryside, with emphasis on the retention of open spaces and on outdoor recreational activities, including recreational tracks in the countryside.
- (2) It is hereby further declared that, having regard to the general purposes specified in subsection (1) of this section, every recreation reserve shall be so administered under the appropriate provisions of this Act that---
  - (a) The public shall have freedom of entry and access to the reserve, subject to the specific powers conferred on the administering body by sections 53 and 54 of this Act, to any bylaws under this Act applying to the reserve, and to such conditions and restrictions as the administering body considers to be necessary for the protection and general well-being of the reserve and for the protection and control of the public using it:
  - (b) Where scenic, historic, archaeological, biological, geological, or other scientific features or indigenous flora or fauna or wildlife are present on the reserve, those features or that flora or fauna or wildlife shall be managed and protected to the extent compatible with the principal or primary purpose of the reserve:
    - Provided that nothing in this subsection shall authorise the doing of anything with respect to fauna that would contravene any provision of the Wildlife Act 1953 or any regulations or Proclamation or notification under that Act, or the doing of anything with respect to archaeological features in any reserve that would contravene any provision of [the Historic Places Act 1993]:

- (c) Those qualities of the reserve which contribute to the pleasantness, harmony, and cohesion of the natural environment and to the better use and enjoyment of the reserve shall be conserved:
- (d) To the extent compatible with the principal or primary purpose of the reserve, its value as a soil, water, and forest conservation area shall be maintained.
- 41. Management plans---(1) The administering body shall, within 5 years after the date of its appointment or within 5 years after the commencement of this Act, whichever is the later, prepare and submit to the Minister for his approval a management plan for the reserve under its control, management, or administration.
- (2) The Minister may extend the time within which an administering body is required to submit its management plan to him for approval, where he is satisfied with the progress the administering body has made with the preparation of its management plan.
- (3) The management plan shall provide for and ensure the use, enjoyment, maintenance, protection, and preservation, as the case may require, and, to the extent that the administering body's resources permit, the development, as appropriate, of the reserve for the purposes for which it is classified, and shall incorporate and ensure compliance with the principles set out in section 17, section 18, section 19, section 20, section 21, section 22, or section 23, as the case may be, of this Act for a reserve of that classification.
- (4) The administering body of any reserve shall keep its management plan under continuous review, so that, subject to subsection (3) of this section, the plan is adapted to changing circumstances or in accordance with increased knowledge; and the Minister may from time to time require the administering body to review its management plan, whether or not the plan requires the approval of the Minister under this section.
- (5) Before preparing a management plan for any one or more reserves under its control, the administering body shall---
  - (a) Give public notice of its intention to do so; and
  - (b) In that notice, invite persons and organisations interested to send to the administering body at its office written suggestions on the proposed plan within a time specified in the notice; and
  - (c) In preparing that management plan, give full consideration to any such comments received.
- (5A) Nothing in subsection (5) of this section shall apply in any case where the administering body has, by resolution, determined that written suggestions on the proposed plan would not materially assist in its preparation.

WGN\_DOCS#149348 PAGE 83 of 89

- (6) Every management plan shall be prepared by the administering body in draft form in the first place, and the administering body shall---
  - (a) Give public notice complying with section 119 of this Act stating that the draft plan is available for inspection at a place and at times specified in the notice, and calling upon persons or organisations interested to lodge with the administering body written objections to or suggestions on the draft plan before a specified date, being not less than 2 months after the date of publication of the notice; and
  - (aa) On giving notice in accordance with paragraph (a) of this subsection, send a copy of the draft plan to the Commissioner; and (b) Give notice in writing, as far as practicable, to all persons and organisations who or which made suggestions to the administering body under subsection (5) of this section stating that the draft plan has been prepared and is available for inspection at the place and during the times specified in the notice, and requiring any such person or organisation who or which desires to object to or comment on the draft plan to lodge with the administering body a written objection or written comments before a specified date, being not less than 2 months after the date of giving of the notice; and
  - (c) Make the draft management plan available for inspection, free of charge, to all interested persons during ordinary office hours at the office of the administering body; and
  - (d) Before approving the management plan, or, as the case may require, recommending the management plan to the Minister for his approval, give every person or organisation who or which, in lodging any objection or making any comments under paragraph (a) or paragraph (b) of this subsection, asked to be heard in support of his or its objection or comments, a reasonable opportunity of appearing before the administering body or a committee thereof or a person nominated by the administering body in support of his or its objection or comments; and
  - (e) Where the management plan requires the approval of the Minister, attach to the plan submitted to him for approval a summary of the objections and comments received and a statement as to the extent to which they have been allowed or accepted or disallowed or not accepted.
- (7) Where under subsection (4) of this section the Minister requires an administering body to review its management plan, he may direct that the administering body follow the procedure specified in subsections (5) and (6) of this section, and the administering body shall follow that procedure accordingly as if the review were the preparation of a management plan.
- (8) Where in terms of its responsibilities under this Act the administering body of any reserve resolves to undertake a comprehensive review of its management plan, the administering body shall follow the procedure specified in subsections (5) and (6) of this section as if the review were the preparation of a management plan.
- (9) Where under subsection (4) of this section the administering body considers any change not involving a comprehensive review to its management plan is required, it may, if it thinks fit, follow the procedure specified in subsections (5) and (6) of this section.

- (10) The administering body or committee or person before which or whom any person appears at any hearing in support of any objection or comments shall determine its or his own procedure at the hearing.
- (11) The administering body shall in the exercise of its functions comply with the management plan for the reserve and any amendment thereof, being, in the case of a plan or an amendment that requires the approval of the Minister, a plan or an amendment so approved.
- (12) No approval by the Minister for the purposes of this section shall operate as an approval or a consent for any other purpose of this Act.
- (13) Where a recreation reserve is vested in a local authority or a local authority is appointed to control and manage a recreation reserve, the local authority shall not be required to submit its management plan to the Minister for approval, unless the terms of vesting or of appointment to control and manage the reserve so require:

Provided that the local authority shall make its management plan available for inspection by or on behalf of the Minister whenever so required.

- (14) The Minister may, by notice to them, require the administering bodies of reserves in any locality to consult with each other in the preparation of their management plans so that the management plans are integrated for the benefit of the locality.
- (15) Where under this Act the approval or consent of the Minister is required to any action by an administering body, the Minister may, at his discretion, refuse to grant his approval or consent unless and until the administering body has submitted its management plan for approval (whether or not the plan otherwise requires the approval of the Minister under this section) and the plan has been approved by him.
- (16) This section shall not apply in respect of any Government purpose reserve or local purpose reserve unless the reserve is vested in an administering body or an administering body is appointed to control and manage the reserve, and the Minister in the notice of vesting or notice to control and manage directs that this section is to apply in respect of the reserve.

#### **Historic Places Act**

- 9. Application of sections 10 to 20—
- (1)Sections 10 to 20 of this Act shall apply to every archaeological site, whether or not the site is entered on the Register.
- (2)Sections 10 to 20 of this Act shall also apply to any site that is not referred to in paragraph (a) of the definition of the term ``archaeological site" in section 2 of this Act but is declared by the Trust on reasonable grounds, by notice in the Gazette and by public notice, to be a site that is or may be able, through investigation by archaeological methods, to provide significant evidence relating to the historical and cultural heritage of New Zealand.

WGN\_DOCS#149348 PAGE 85 of 89

- (3)As soon as practicable after a declaration is notified in the Gazette under subsection (2) of this section, the Trust shall serve on the owner or occupier affected a notice in writing setting out the terms of the declaration.
- 10. Archaeological sites not to be destroyed, damaged, or modified—
- (1)Except pursuant to an authority granted under section 14 of this Act, it shall not be lawful for any person to destroy, damage, or modify, or cause to be destroyed, damaged, or modified, the whole or any part of any archaeological site, knowing or having reasonable cause to suspect that it is an archaeological site.
- (2)Except as provided in section 15 or in section 18 of this Act, it shall not be lawful for any person to carry out any archaeological investigation that may destroy, damage, or modify any archaeological site.
- 11. Application to destroy, damage, or modify archaeological site—
- (1)Any person wanting to destroy, damage, or modify the whole or any part of any archaeological site shall first apply to the Trust for an authority to do so.
- (2)An application for an authority to destroy, damage, or modify an archaeological site shall include the following information:
  - (a)A description of the activity for which the authority is sought and its location:
  - (b)A description of the archaeological site over which authority is sought to modify:
  - (c)An assessment of any archaeological, Maori, or other relevant values and the effect of the proposal on those values:
  - (d)A statement as to whether consultation with tangata whenua and any other person likely to be affected—
    - (i)Has taken place, in which case details of such consultation shall be provided, including the identity of the parties involved and the nature of the views expressed; or
    - (ii)Has not taken place, in which case reasons as to why such consultation has not taken place shall be provided:
- (e) The consent of the owner if the owner is not the applicant.
- (3) The Trust may, by written notice to the applicant, require the applicant to provide further information relating to the application.
- 12. Application for general authority to destroy, damage, or modify archaeological site—

- (1) Any person wanting to destroy, damage, or modify the whole or any part of—
- (a)All archaeological sites within a specified area of land; or
- (b) Any class of archaeological site within a specified area of land,—

may, instead of making an application under section 11 of this Act, make an application under this section for the grant of a general authority under section 14 of this Act.

- (2)Subsection (1) of this section applies notwithstanding that some or all of the sites or possible sites within the specified area of land have not been recorded or otherwise previously identified.
- (3)Sections 11(2), 11(3), and 14 of this Act shall apply with the necessary modifications to an application for a general authority made under subsection (1) of this section.
- 13.Investigation where no authority application lodged—

Where the Trust has reasonable cause to believe that work that will destroy, damage, or modify any archaeological site will proceed and where no application for an authority has been made under section 11 or section 12 of this Act, the Trust may—

- (a) Carry out an investigation for the purpose of obtaining information on whether or not an archaeological site exists and whether an authority is necessary; and
- (b)Recover an amount not exceeding the cost of such investigation from the owner or occupier of the land on which there is believed to be an archaeological site or from any person carrying out the work.
- 14. Powers of Trust in relation to authority application—
- (1)On receipt of an application for an authority to destroy, damage, or modify any archaeological site or sites under section 11 or section 12 of this Act, the Trust may, subject to subsection (3) of this section, exercise one or more of the following powers:
- (a)Grant an authority in whole or in part, subject to such conditions as it sees fit: (b)Decline to grant an authority in whole or in part:
- (c)Exercise all or any of the powers specified in any of sections 5, 16, 17, 18, and 21 of this Act.
- (2)Where an application is made for a general authority, under section 12 of this Act, the Trust shall grant that application only if it is satisfied on reasonable grounds that there is no particular benefit to justify the likely cost of locating and identifying—
- (a) Every individual site present within the specified area of land; or
- (b) Every individual site of the class to which the application relates that is present within that area.

WGN\_DOCS#149348 PAGE 87 of 89

- (3) Where an application made under subsection (2) of this section relates to a site or sites that the Trust considers to be a site of Maori interest, the Trust shall refer that application to the Maori Heritage Council to make such recommendations as Greater Wellington may consider appropriate, following such consultation as Greater Wellington considers appropriate.
- [(3A) In exercising a power under any of subsections (1) to (3), the Trust must have regard (in accordance with the provisions of the relevant Act) to a statutory acknowledgement that relates to the site or sites concerned.]
- (4) The Trust shall make its decision within 3 months after an application in respect of a site is lodged with the Trust under section 11 or section 12 of this Act, unless the Trust, by written notice to the applicant, requires the applicant to provide further information relating to the application.
- (5) Subject to subsections (6) and (7) of this section or where the Trust requires further information under subsection (4) of this section, the Trust may extend the time period specified in subsection (4) of this section.
- (6) When exercising its power under subsection (5) of this section, the Trust shall have regard to—
- (a) The interests of any person who, in its opinion, may be directly affected by the extension; and
  - (b) The necessity to achieve adequate assessment of the application.
- (7) The extension of a time period under subsection (5) of this section shall not have the effect of more than doubling the maximum time period specified in subsection (4) of this section.
- (8) If the Trust extends the time period specified under subsection (4) of this section, it shall without delay notify every person who, in its opinion, is directly affected by the extension of the time period of—
- (a) The reasons for the decision; and
  - (b) The new time limit within which any action must be completed.
- (9) The Trust shall advise the appropriate local authority of any decision made under subsection (1) of this section.
- (10) An authority granted under subsection (1) of this section shall be deemed to lapse on the expiry of 2 years after the date of the granting of that authority.

# Appendix 2 – History of Regional Council-owned land on regional parks

#### **Battle Hill**

• Purchased in its entirety from the Crown in 1987, for plantation forestry and recreational purposes.

#### Queen Elizabeth Park

• All Crown land.

# Kaitoke Regional Park

The land was either purchased by a predecessor of Greater Wellington for water supply and transferred to Greater Wellington upon its formation, or purchased by Greater Wellington for water supply purposes. In either case, the land has been made available for recreation. Major acquisitions are:

- ex-New Zealand Forestry Service land swapped for Council land in Orongorongo
- ex-Water Supply Board land transferred to Greater Wellington
- blocks in Te Marua and Pakuratahi purchased by Greater Wellington from private owners for water supply.

# Belmont Regional Park

Regional Council-owned land makes up around 8% of park land:

- Cornish Street block purchased from private owners in 1988 for recreation
- Stratton Street block purchased by the Wellington Regional Water Board in 1977 from private owners for recreation.

# East Harbour Regional Park

Regional Council-owned blocks include:

- lakes block bought from the private owner in 1992 with contributions from DoC, the QEII Trust and Forest and Bird)
- Wainuiomata block small block near Wainuiomata Coast Road purchased from the private owner (Wainuiomata Golf Club) in 1987.

WGN\_DOCS#149348 PAGE 89 of 89



Water, air, earth and energy: elements in Greater Wellington's logo combine to create and sustain life. Greater Wellington promotes **Quality for Life** by ensuring our environment is protected while meeting the economic, cultural and social needs of the community.

# FOR FURTHER INFORMATION

The Greater Wellington Regional Council Wellington Office P O Box 11 646 T 04 384 5708 F 04 385 6960 W www.gw.govt.nz

Cover photo of Kaitoke Regional Park by Steven Edwards.

Greater Wellington is the promotional name of the Wellington Regional Council

Published December 2003

GW/PF-G-03/81

parks\_forests\_cover.indd 2 15/12/2003, 9:01:07 a.m.